## **South Niagara Falls Wastewater Solutions** Schedule C Class Environmental Assessment



**South Niagara Falls Wastewater Solutions** Municipal Schedule 'C' Class Environmental Assessment

Public Information Centre No. 4

**Recommendations and Preliminary Preferred Design Concepts** 



### February 9, 2022



## Study Background and Purpose

### Key issues addressed by the MSP (2017):

- Accommodating growth,
- Managing wet weather flows.

### **Preferred Solution from the MSP (2017):**

- Build a new wastewater treatment plant in South Niagara Falls, and,
- Improve the existing sewer system and connect it to the new plant.

- •





Foundation for this Study: The Niagara Region Water and Wastewater Master Servicing Plan Update (MSP 2017)

Improving and increasing capacity in the existing sanitary and combined stormwater systems, and,

The Master Servicing Plan Update was adopted by Niagara Region Council in 2017.

The purpose of the South Niagara Falls Wastewater Solutions Class EA is to determine:

• Where to locate the new wastewater treatment plant in South Niagara Falls, • Which body of water will receive the clean, treated water from the new plant, and, How best to integrate the wastewater network to address growth, make the system as efficient as possible, and manage wet weather.

This is defined as the Problem and Opportunity Statement under the Class EA process



February 9, 2022



### PIC No. 4 Objectives

### **Key Dates**

### February 9, 2022:

New information posted to project website and live presentation (6-7pm)

### February 10, 2022:

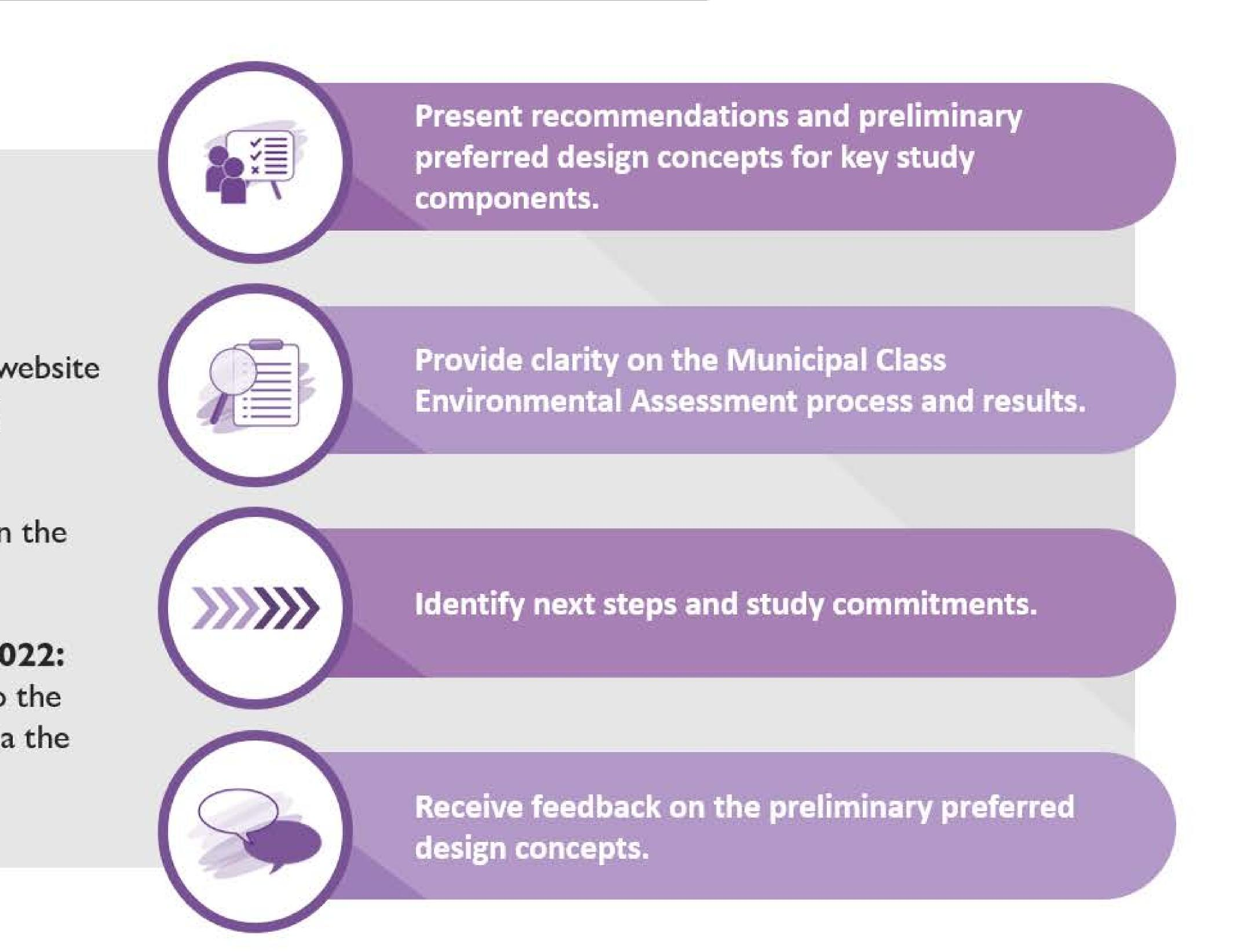
Recorded presentation available on the project website

### February 9 to February 23, 2022:

Submit questions or comments to the Niagara Region Project Manager via the project website







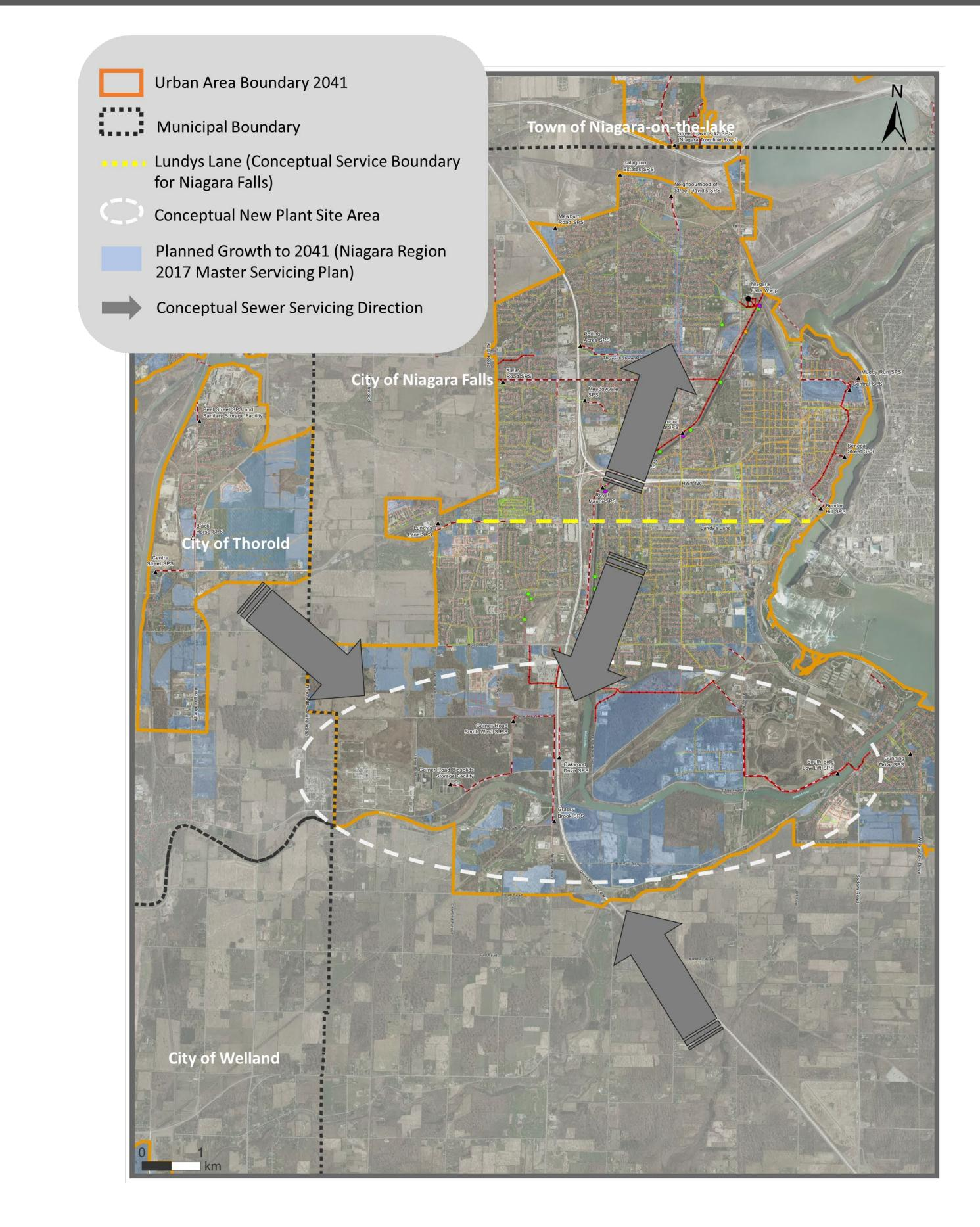


PIC No. 4 February 9, 2022

This is the fourth and final PIC for this study.



## **Planning Context and Servicing Needs**





South Niagara Falls Wastewater Solutions Municipal Schedule 'C' Class Environmental Assessment

## **Growth and Flow Projections** TODAY 2041

130,837 People and Jobs



**Planned Wastewater Treatment Plant** Capacity\*\*





- \*\*



PIC No. 4 February 9, 2022

Total City of Niagara Falls

185,310 People and Jobs

New Wastewater Treatment Plant

53,467



Approximate Average Daily Flow Projections





Initial planned capacity will address growth needs beyond 20 years as well as firm capacity for all treatment processes.

Wastewater Treatment Plant site planning will consider future expansion to 60 MLD for post 2041 growth.



## Achieving our Study Commitments

### **1. Protect the environment:**

- Reduce pollution into rivers and the environment
- Minimize flooding (i.e., overflows, basements)

### 2. Provide flexibility for the future:

- Ensure the facility has ability to respond to changing regulations and needs
- Free up capacity in existing infrastructure

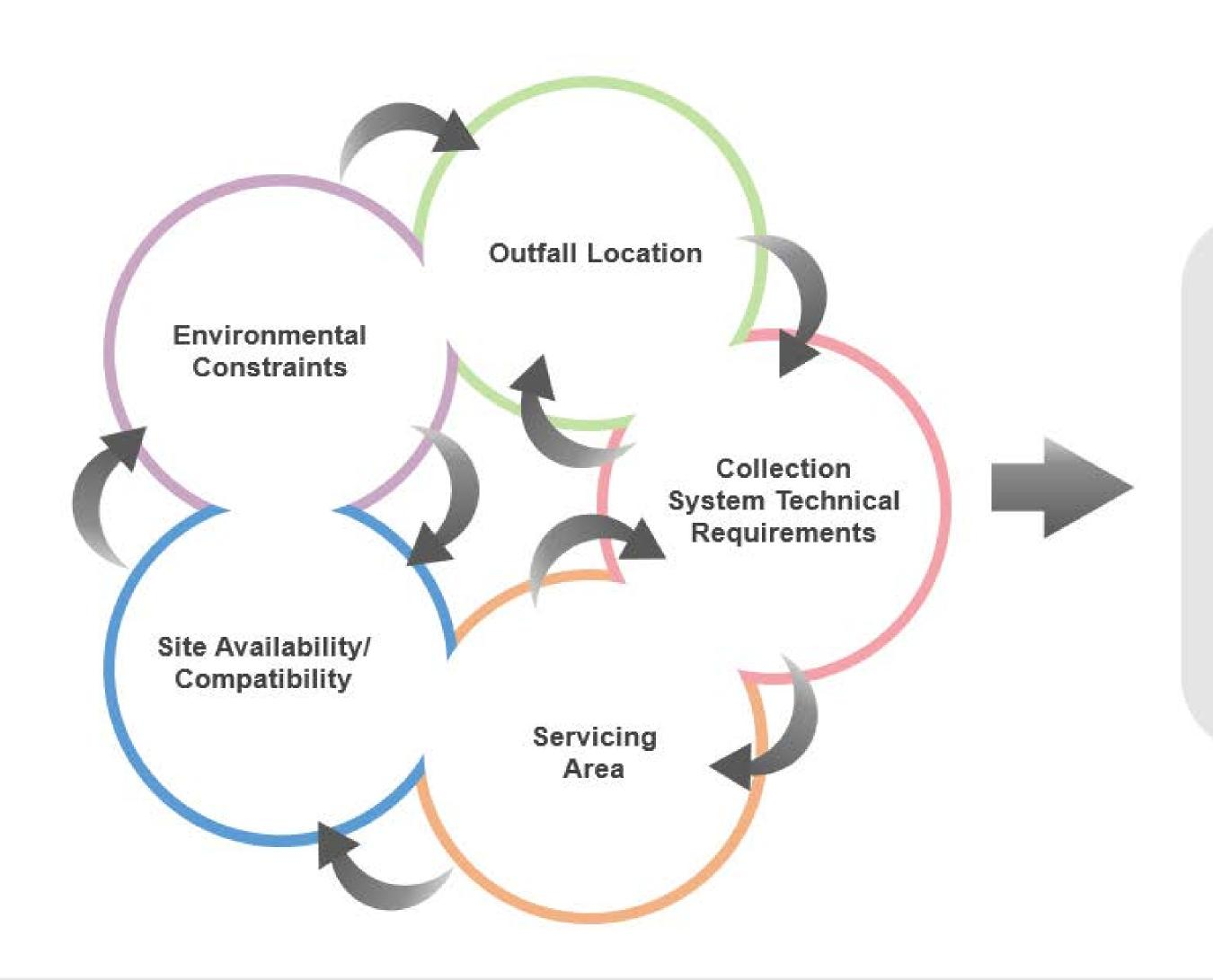


### 3. Accommodate growth:

- Increase system capacity • Support economic development

### 4. Establish the new WWTP as a community asset:

- - noise, and traffic





February 9, 2022

### Mitigate and manage issues such as odour,

#### **Preferred Solution**

- Supports servicing planned and future growth
- Minimizes sewage pumping stations
- Reduces combined sewer overflows
- Maximizes flexibility for the future
- Optimizes cost phasing/ management



## Where are we in the Study Process?

### Municipal Class EA (MCEA) Process:

- This study will satisfy Phases 1 to 4 of MCEA Process
- The current Phase 3 process will:
  - Identify design concept alternativ
  - Prepare detailed solution invento
  - Evaluate comprehensive design alternatives
  - Select the preliminary preferred concepts and technologies
  - Identify impacts and how to addr
  - **Public Information Centre No.**
  - Confirm the preferred design cor technologies



of the	PHASE 1	PHASE 2	PHASE 3	PHASE 4	PHASE 5
	Problem or Opportunity	Alternative Solutions	Alternative Design Concepts for Preferred Solution	Environmental Study Report	Implementation
ives	Identify Problem or Opportunity	Identify Alternative Solutions to Problem or Opportunity	Identify Alternative Solutions to Problem or Opportunity	Complete Environmental Study Report	Complete Contract Drawings and Tender Documents
ory n concept	Discretionary Public Consultation to Review Problem or Opportunity (PIC No. 1)	Inventory Natural, Social, Economic Environment	Detail Inventory Natural, Social, Economic Environment	Environmental Study Report Placed on Public Record	Proceed to Construction and Operation
design		Identify Impact of Alternative Solutions on the Environment, and Mitigating Measures (PIC No. 2)	Identify Impact of Alternative Designs on Environment, and Mitigating Measures	Notice of Completion to Review Agencies and Public	Monitor for Environmental Provisions and Commitments
Iress them		Evaluate Alternative Solutions: Identify Recommended Solutions	Evaluate Alternative Designs: Identify Recommended Solutions	Copy of Notice of Completion to MECP-EA Branch	2022 - 2027
oncepts and		Consult Review Agencies and Public. RE: Problem or Opportunity and Alternative Solutions (PIC No. 3)	Consult Review Agencies and Previously Interested and Directly Affected Public. (PIC No. 4)	Opportunity to Request Minister Within 30 Days of Notification to Request and Order	
		Validate & Select Preferr Solution	We are here! Select Preferred Design	Spring 2022	
			Preliminary Finalization of Preferred Design		



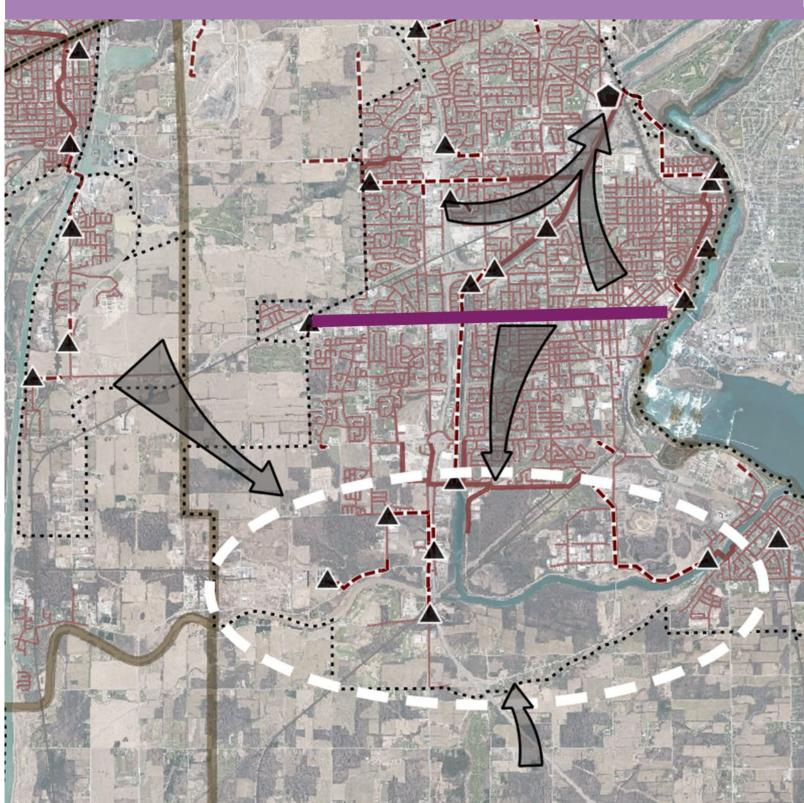
PIC No. 4 February 9, 2022

**MEA Mandated Requirements:** https://municipalclassea.ca/manual/page10.html



## Phase 1 and 2 Class EA Overview

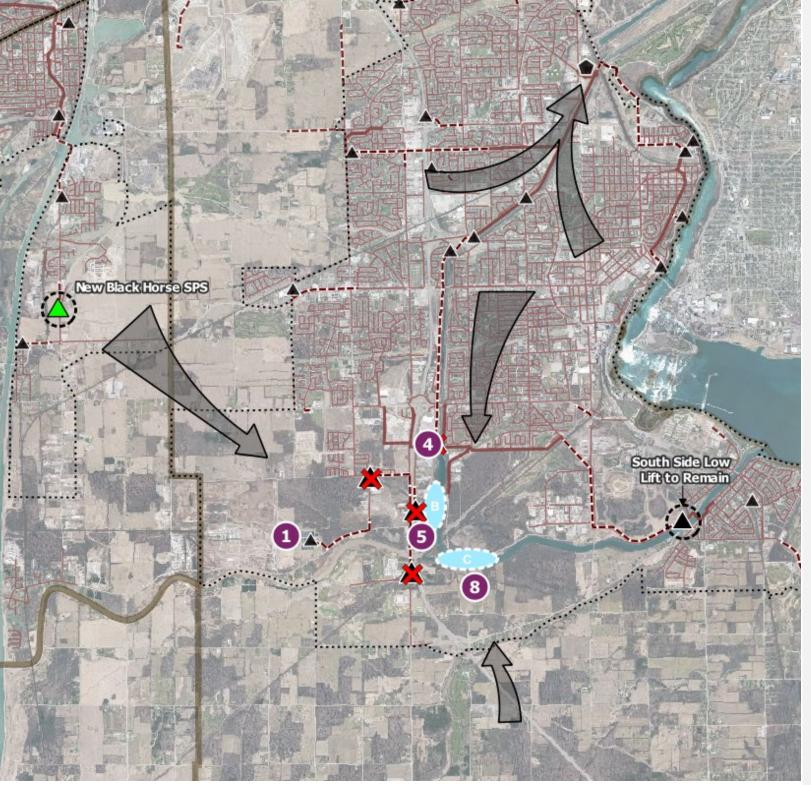
### 1 – Problem / Opportunity



- Treatment Plant (WWTP)
- completed

### 3 – Screening Short List of Alternatives

- Short list of alternatives selected: ✤ 4 WWTP sites ✤ 2 outfall locations
- Confirmed future storage needs for local Sewage Pumping Stations (SPSs):
  - ✤ 1 new Thorold SPS (Black Horse) 3 or 4 SPSs have opportunity to
  - decommission
- Additional site and outfall investigations completed to support selection of the preliminary preferred solution

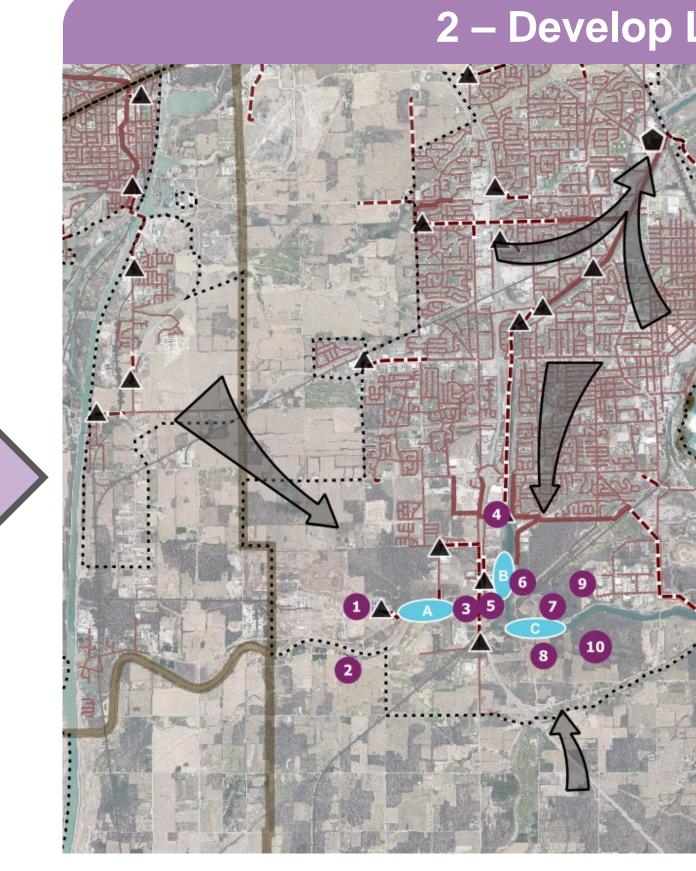




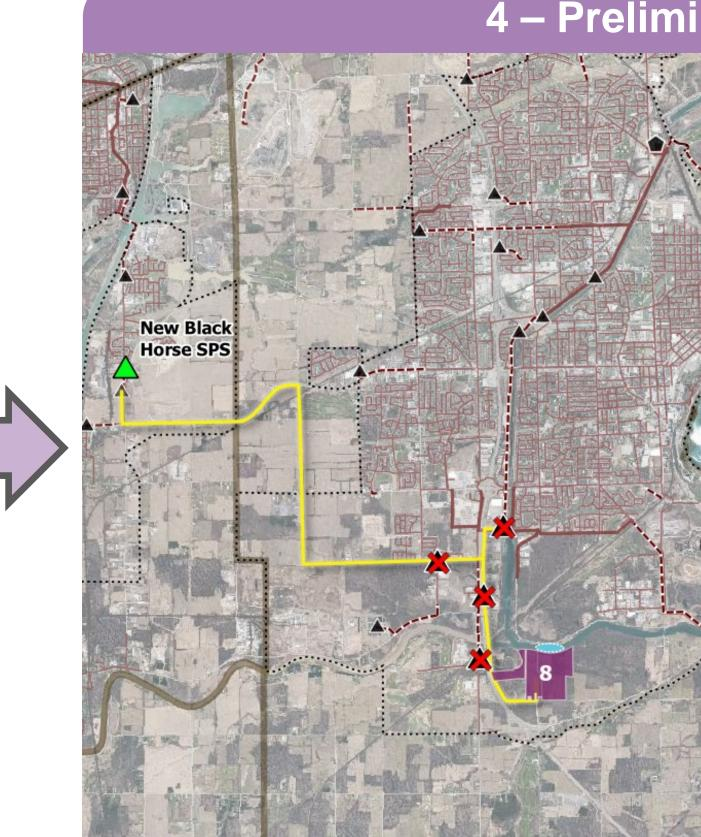


• Study need and objectives confirmed • Wastewater servicing boundary defined for existing and new Wastewater • General new WWTP siting area selected Baseline study area investigations

• Presented at PIC No.1 on May 29, 2019



Presented at PIC No.2 on Nov 20, 2019





**Conceptual Flows** 

WWTP Siting Area



**Conceptual Service Boundary** 





PIC No. 4 February 9, 2022

#### 2 – Develop Long List of Alternatives

- Study area reviewed for suitable WWTP sites and plant outfall receiving waterbodies
- Long list of alternatives selected: ✤ 10 WWTP sites
  - ✤ 4 outfall locations
- Additional site and outfall investigations completed
- Conceptual review of wastewater servicing routes to all long list alternatives
- Evaluation of long list alternatives completed to select short list
- Presented at PIC No.2 on Nov 20, 2019

### 4 – Preliminary Preferred Solution

- Preliminary preferred solution selected:
  - ✤ 1 WWTP site (Option #8)
  - ✤ 1 outfall location at Welland River East (Chippawa Creek)
  - Conceptual trunk sewer from High Lift SPS to WWTP site
  - Conceptual Thorold South servicing alignment selected
  - 1 new Thorold SPS site selected
- WWTP site boundary includes 6811 and 7047 Reixinger Road pending further investigations and siting evaluation
- Outfall location boundary refined following assimilative capacity study (water quality investigation) results
- Presented at PIC No.3 on Mar 11, 2020



Sewer Alignment

WWTP Site

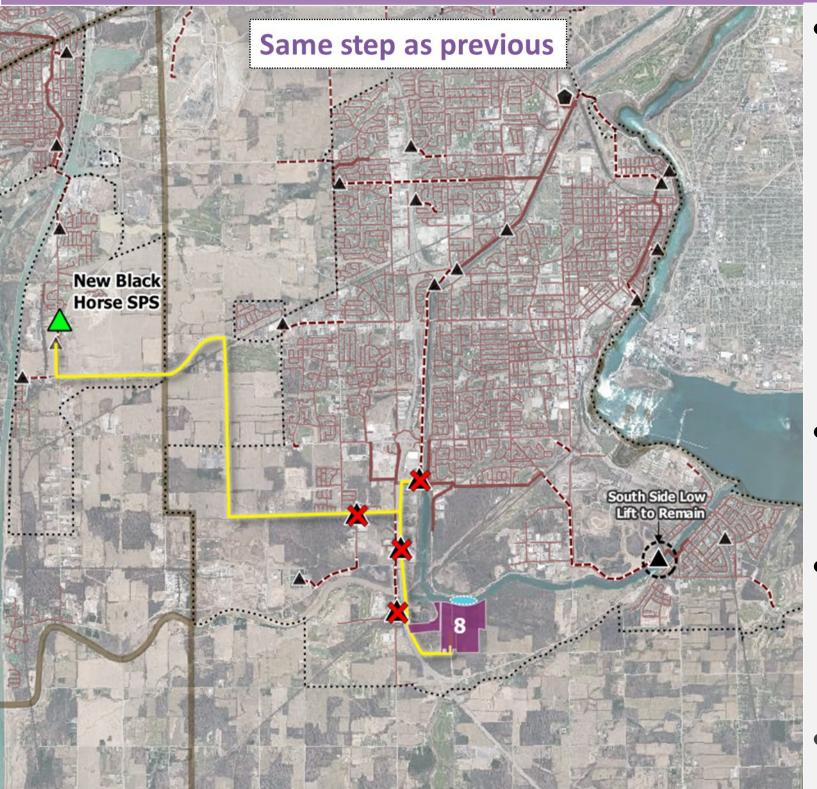


SPS to decommission

New SPS

## Phase 2 Class EA Validation Process

### 4 – Preliminary Preferred Solution



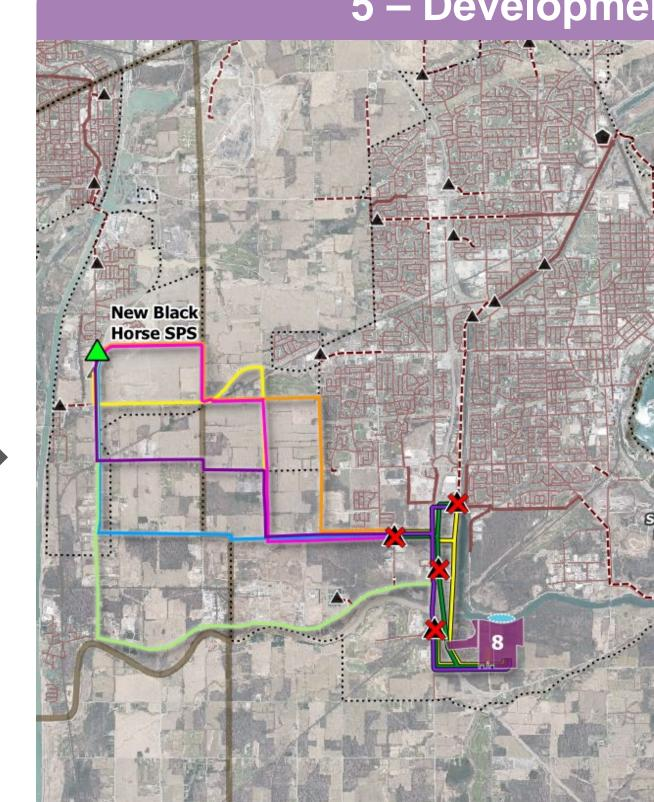
- Preliminary preferred solution selected: ✤ 1 WWTP site (Option #8) ✤ 1 outfall location at Welland River

  - East (Chippawa Creek)
  - Conceptual trunk sewer from High Lift SPS to WWTP site
  - Conceptual Thorold South servicing alignment selected
  - ✤ 1 new Thorold SPS site selected
- WWTP site boundary includes 6811 and 7047 Reixinger Road pending further investigations and siting evaluation
- Outfall location boundary refined following assimilative capacity study (water quality investigation) results

## 6 – Detailed Evaluation of Alternative Alignments investigations New Blac alignment selected selected Screened out alternatives shown in red




**South Niagara Falls Wastewater Solutions Municipal Schedule 'C' Class Environmental Assessment** 

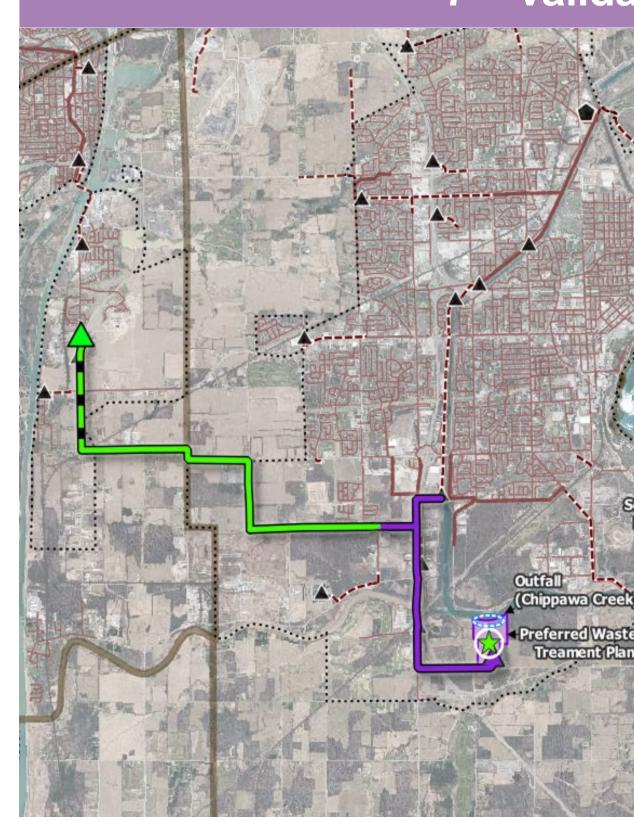


• Presented at PIC No.3 on Mar 11, 2020

- Secondary evaluation completed to capture new environmental, social/cultural, technical, legal, and financial considerations following detailed
- WWTP Site #8 alternative layouts explored on 6811 and 7047 Reixinger Road • Outfall to Chippawa Creek confirmed
- New Montrose Road trunk sewer
- New Black Horse SPS site confirmed • New Thorold South sewer alignment

New information for PIC No.4







Preferred Thorold Servicing Alignment

**Outfall Location** 

Preferred Montrose Road Trunk Sewer





PIC No. 4 February 9, 2022

### 5 – Development of Alternative Alignments

- Detailed Thorold South alignment investigations completed to validate the preliminary preferred solution
- New information for PIC No.4

### 7 – Validated Preferred Solution


- Preferred solution validated
  - ✤ WWTP site refined to only include 6811 Reixinger Road, Niagara Falls ON
  - Outfall to Chippawa Creek confirmed
  - Trunk sewer alignment refined to Montrose Road
  - New Black Horse SPS site confirmed
- New sewer servicing provides opportunities to decommission the following SPSs:
  - High Lift SPS
  - Garner Road SPS
  - Oakwood Drive SPS
  - Grassy Brook SPS

New information for PIC No.4

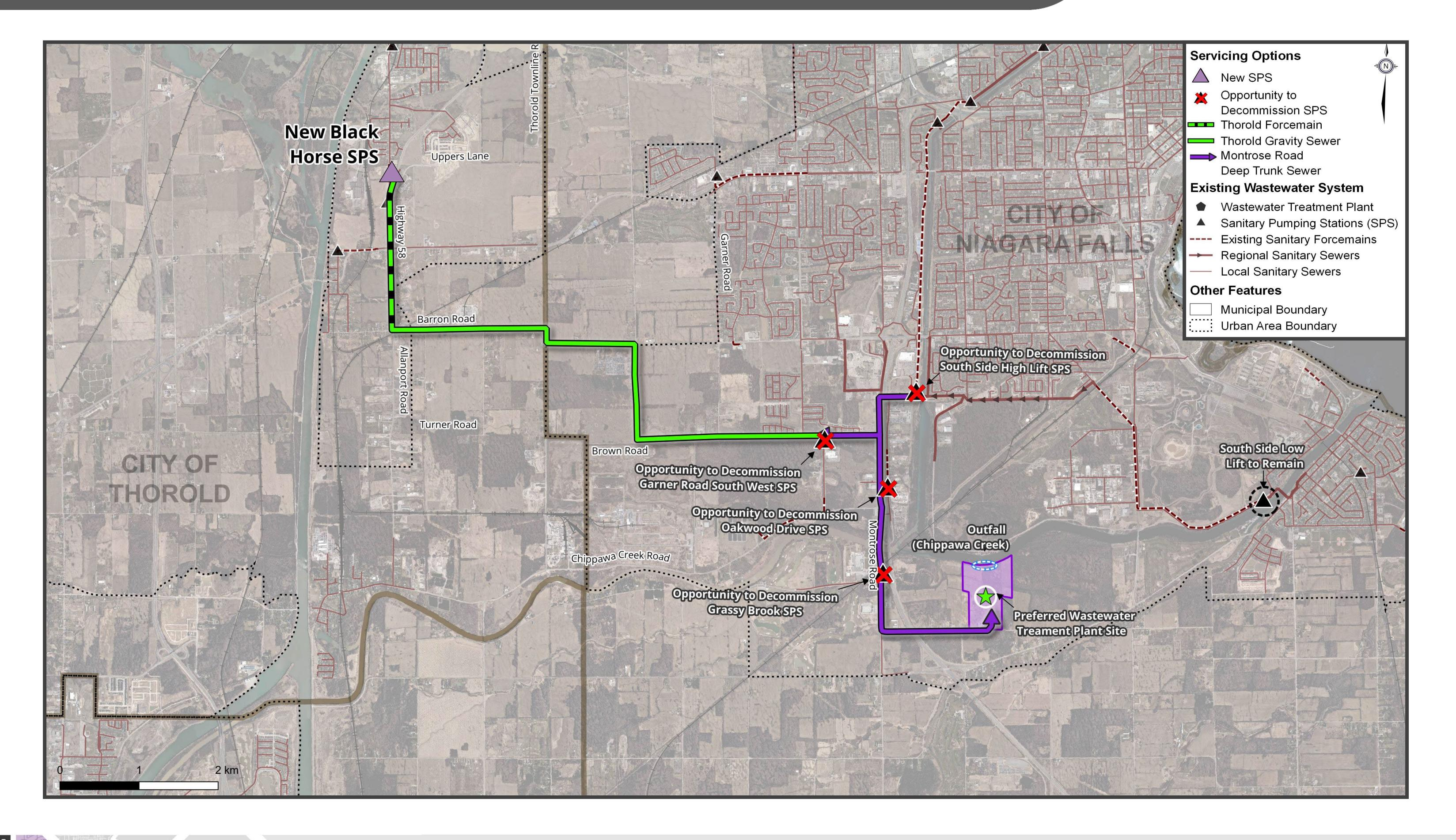




New SPS



## **Step 7: Validated Phase 2 Class EA Solution**






South Niagara Falls Wastewater Solutions Municipal Schedule 'C' Class Environmental Assessment







South Niagara Falls Wastewater Solutions Municipal Schedule 'C' Class Environmental Assessment


## Wastewater Treatment Plant and Plant Outfall Location





### **Preferred WWTP Site**





South Niagara Falls Wastewater Solutions Municipal Schedule 'C' Class Environmental Assessment



PIC No. 4 February 9, 2022



### **Preferred WWTP Site Rationale:**

- In the heart of the future growth areas
- Strategic location to maximize gravity servicing to the new WWTP – cost effective collection system strategy
- Expansion flexibility, supports 2051 and beyond growth areas
- Supportive location with MECP for outfall discharge to Chippawa Creek
- Sufficient site area to work within environmental and archaeological constraints
- Manageable property costs
- Site location and sewer alignment provides for:
  - SPS decommissioning and reduced long term operating costs
  - Significant wet weather overflow reductions



## Phase 3 WWTP Site & Outfall Investigations

The following WWTP site and outfall i design concepts:

### WWTP Site & Outfall Investigations

Natural Environment	•	p d
Environmental Site Assessment (ESA)	•	A C
Archaeological Assessment (AA)	•	A d
Cultural Heritage	•	C ir
Assimilative Capacity Study	•	C S
Air, Odour, and Noise	٠	C S
Agricultural	•	C p
Geotechnical & Hydrogeological	•	C s ir



### The following WWTP site and outfall investigations were completed to support the evaluation of alternative

### Purpose

void/minimize impacts to sensitive features (i.e., rovincially significant wetlands, protect woodlots, etc.) uring site and outfall construction	•	Impa
void known sources of soil or groundwater ontamination	•	Phas Phas
void/mitigate on-land or in-water findings or impacts uring site and outfall construction	•	Stag Stag and
Confirm significance of site features to remove/mitigate npact	•	Impa Asse Eval
Confirm treatment needs to meet all regulatory tandards and requirements	•	Impa
Confirm sensitive receptors to avoid/mitigate impacts to urrounding environments	•	Impa
Confirm existing and future land use to remove/mitigate otential agricultural impact	•	Scre
Confirm solution meets technical needs through ubsurface (soil, bedrock, and groundwater) nvestigations	•	Preli



PIC No. 4 February 9, 2022

### Report(s)

### act Assessment

se 1 ESA se 2 ESA

ge 1 AA (land & water) ge 2 AA (completed on 7047 Reixinger Road portions of 6811 Reixinger Road)

act Assessment essment Report luation Report

act Assessment

act Assessment

ening Assessment

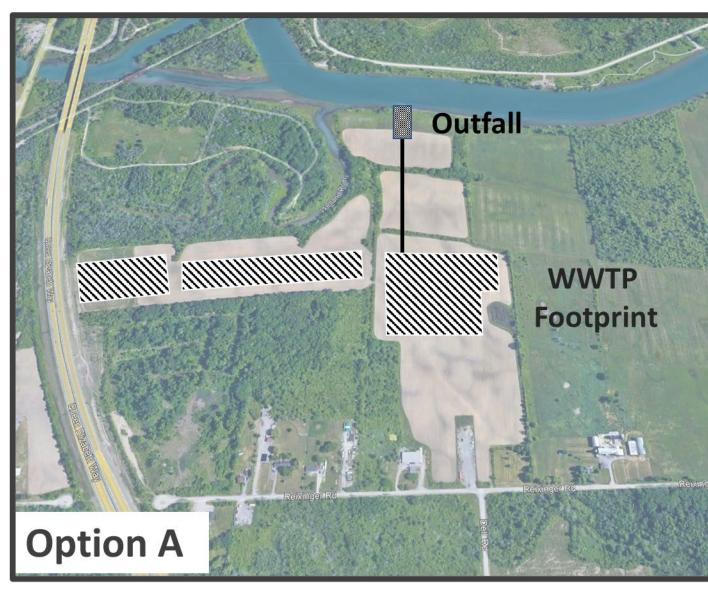
iminary Assessment





## WWTP Layout & Outfall Alternatives

- Alternative layouts were considered within the preferred site (6811 & 7047 Reixinger Road)
- Options A-F show conceptual WWTP facility footprints and related outfall alignments
- Key siting considerations include:
  - Ministry setbacks/guidelines
    - **Environmental features**
    - Air, odour, noise impacts
  - Archaeological potential
  - Cultural heritage significance
  - Site access for operations and maintenance
  - Future flexibility for expansion and technology needs









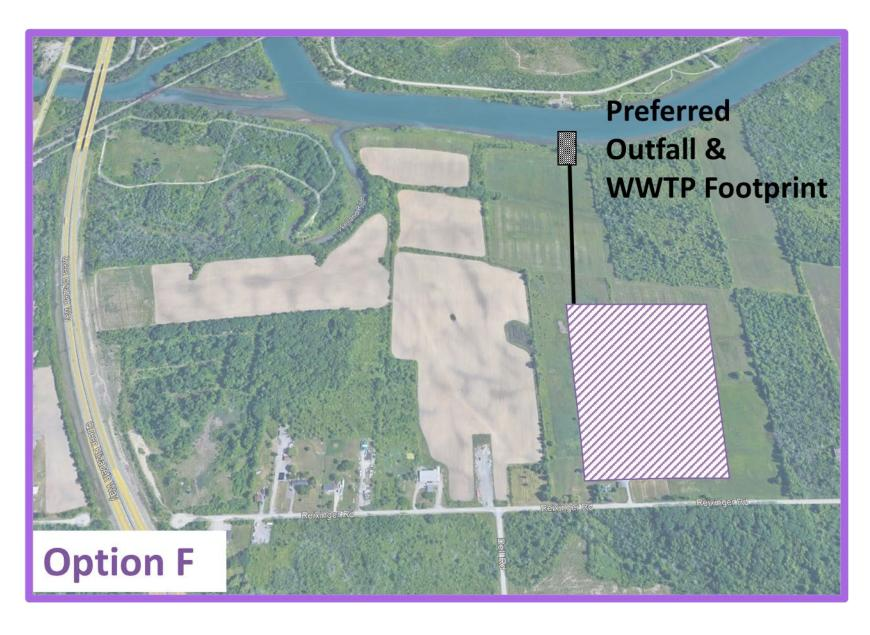








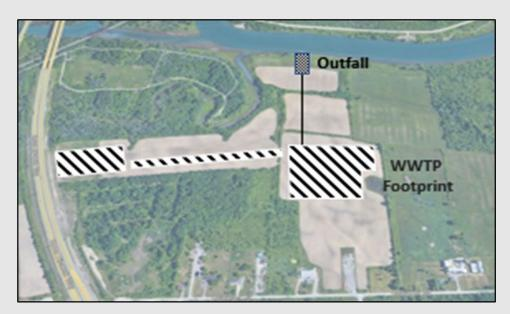






## WWTP & Outfall Evaluation


### **Option A**



- Requires additional investigations and significant resources to clear known archaeological sites (financial and schedule implications)
- Does not meet Ministry approval setbacks from sensitive environmental features
- Good distance and screening from existing residential with low potential for air, odour, and noise impacts (natural buffers)
- No anticipated impacts from cultural heritage or contaminated soils
- Less efficient site layout with limited flexibility for future expansion
- Requires new access road adjacent to the QEW

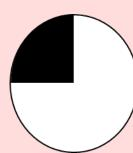
# <section-header>

- Requires additional investigations and significant resources to clear known archaeological sites (financial and schedule implications)
- Does not meet Ministry approval setbacks from sensitive environmental features
- Good distance and screening from existing residential with low potential for air, odour, and noise impacts (natural buffers)
- No anticipated impacts from cultural heritage or contaminated soils
- Less efficient site layout with limited flexibility for future expansion




**Least Preferred** 

#### Least Preferred



#### Preferability



**Option C** 



- No anticipated archaeological impacts based on previously completed Stage 2 Assessment
- Closest alternative to existing residential from air, odour, and noise perspective (potential conflict with Ministry setbacks)
- Strategy requires purchasing multiple Reixinger fronting properties to meet Ministry setback guidelines and provide sufficient site access for plant operations
- No anticipated impacts from cultural heritage or contaminated soils
- Less efficient site layout with limited flexibility for future expansion

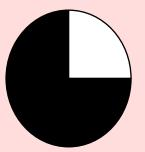


- Requires additional investigations to clear known archaeological sites in northern extent
- Land surrounding WWTP footprint is limited by sensitive environmental and known archaeological findings (potential conflict with Ministry setbacks)
- Good distance from existing residential with low potential for air, odour, and noise impacts (natural buffers)
- No anticipated impacts from cultural heritage or contaminated soils
- Strategy requires the purchase of two (2) properties for siting needs
- Requires the purchase of both properties now to secure land for future expansion

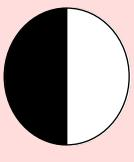


- Requires additional investigations and significant resources to clear known archaeological sites (financial and schedule implications)
- Requires removal of significant wooded area and increases impact to surrounding environment
- Furthest removed from existing residential with low potential for air, odour, and noise impacts
- No anticipated impacts from cultural heritage or contaminated soils
- Would still need additional property for flexibility of future expansion

**Less Preferred** 



#### Less Preferred





PIC No. 4 February 9, 2022


#### **Option E**

#### Option F



- Select areas require additional investigations to clear archaeological potential
- No anticipated impacts to sensitive environmental features
- Good distance from existing residential with low potential for air, odour, and noise impacts (natural buffers)
- No anticipated impacts from cultural heritage or contaminated soils
- Requires removal of one (1) residential house and barn
- Provides direct sewer connection and site access for maintenance and operations from Reixinger Road
- Strategy requires the purchase of one (1) property only for current and future siting needs
- Provides greatest flexibility for future expansion

#### Preferred



**Less Preferred** 

## Preferred WWTP Layout & Outfall Alignment

### Refined WWTP Property Needs:

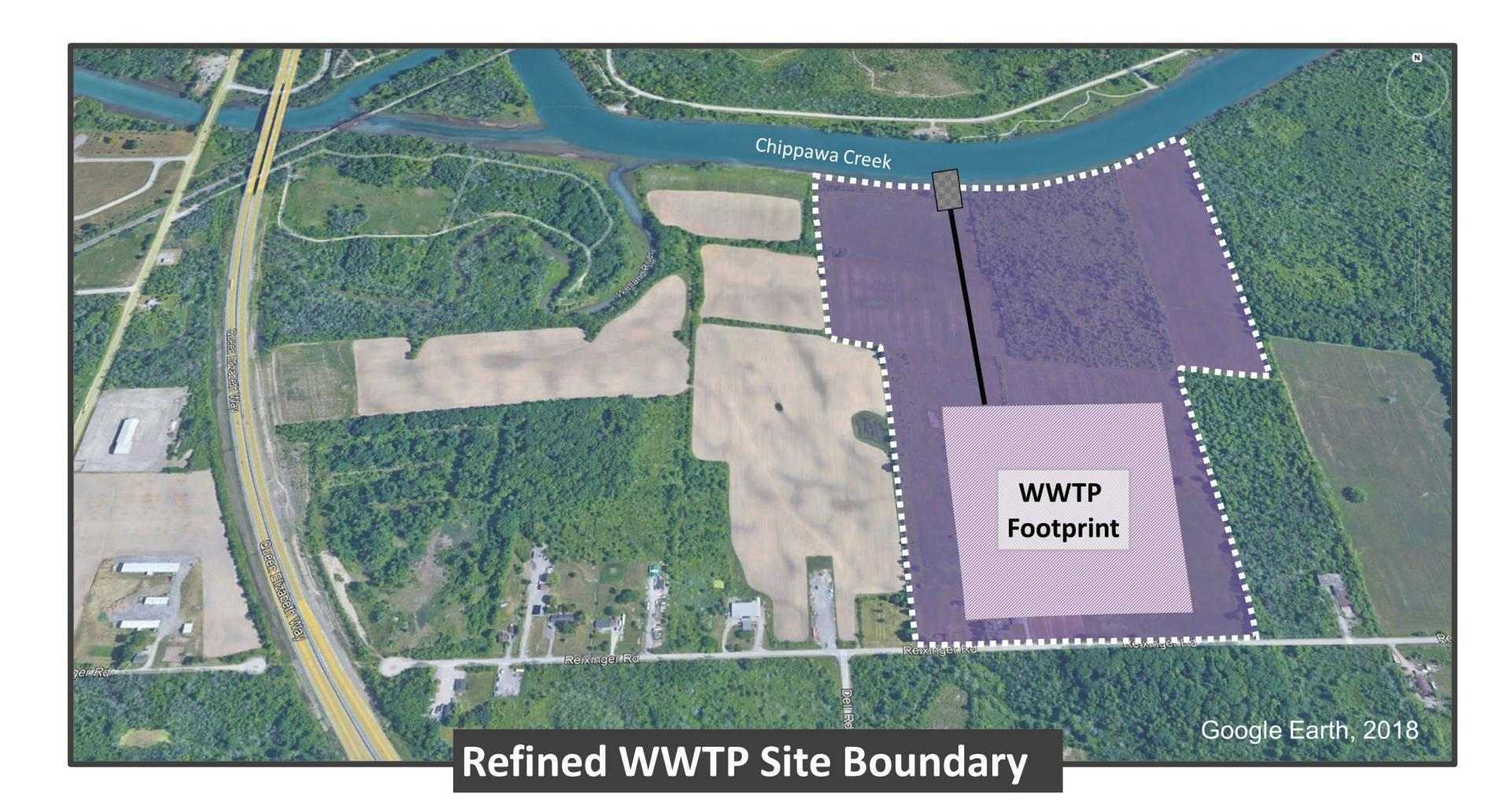
- Requires one (1) property acquisition (6811 Reixinger Road, Niagara Falls, ON)
- Site supports Phase 1 (30 MLD) WWTP and provides flexibility for future expansion

### > WWTP Footprint:

- Avoids sensitive environmental features & setbacks
- Distanced from existing residential to mitigate potential air, odour, & noise impacts Cultural heritage potential removed through site
- investigations
- Removed from known archaeological sites. Prior to construction, further investigations will be required to confirm potential mitigation
- Provides direct access from Reixinger Road

#### **Outfall:**

- approval requirements
- isolated environmental considerations
- outfall corridor





PIC No. 4 February 9, 2022

Receiving waterbody (Chippawa Creek) meets Ministry

Alignment requires river edge work for installation and

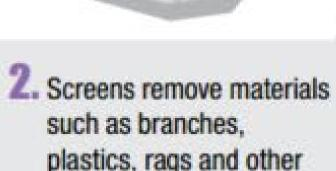
Additional archaeological work will be required for the


## Wastewater Treatment Process

### **TYPICAL WASTEWATER TREATMENT IN NIAGARA REGION**



Wastewater from our sinks, tubs and toilets drains through sewers to a wastewater treatment plant.





plastics, rags and other untreatable debris.

3. The wastewater flows into clarifiers, which allow remaining solids to settle or float to the surface over several hours.

#### Preliminary Treatment

#### Primary Treatment

Mechanical screens and vortex grit removal remove larger debris from the wastewater

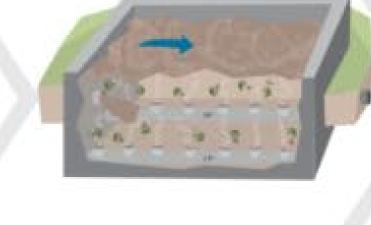
Conventional primary clarifier with separate waste activated sludge thickening

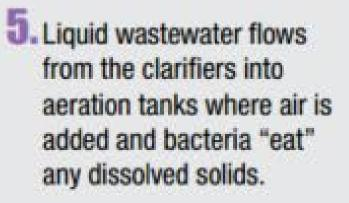
### TECHNOLOGIES WERE REVIEWED AND RECOMMENDATIONS WERE MADE FOR EACH PROCESS COMPONENT



**South Niagara Falls Wastewater Solutions Municipal Schedule 'C' Class Environmental Assessment** 









4. These solids are pumped to a set of digesters where they are further broken down before being sent to a biosolids storage facility for fertilizer production. Bio-gas is produced during the digestion process and used within the plant.

6. Ferric chloride is added to remove phosphorus from the wastewater. Too much phosphorous can promote algae growth in our lakes and rivers.

### Solids **Treatment**

#### Secondary Treatment

Separate thickening of solids to remove some water prior to being broken down in anerobic digesters

Conventional activated sludge (CAS) process with aeration tanks and secondary clarifiers




PIC No. 4 February 9, 2022

. The wastewater is sent to the final clarifiers where the wastewater and bacteriamixture separates.

8. Chlorine is added to disinfect the wastewater, killing bacteria and viruses. The chlorine is removed before being safely returned to the nearest lake or river.

#### Disinfection

Chlorination to remove pathogens and dechlorination to remove residual chlorine before the clean water is discharged to the river

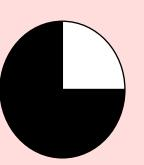


## **Treatment Technology Evaluation**


### **Option 1 Biological Aerated Filter (BAF)**

- Process eliminates the need for secondary clarifiers
- Requires additional areas for effluent storage and backwash water storage tanks
- To meet Phase 1 WWTP capacity of 30 MLD (and future effluent quality requirements), the following components are required:
  - Construct BAF tanks
  - Install primary effluent pumps
  - Install screens upstream of the BAF tanks
  - Install secondary effluent/backwash water storage tank and backwash pumps

### **Less Preferred**







Three (3) key treatment technologies were evaluated for the new WWTP. These alternatives all meet wastewater treatment requirements but have varied infrastructure needs, costs, and future flexibility.

Option 2 Biological Nutrient Removal (BNR)	
<ul> <li>To meet Phase 1 WWTP capacity of 30 MLD (and future effluent quality requirements), the following components are required:</li> </ul>	• To m future comp
<ul> <li>Construct two (2) plug flow bioreactors. Each baffled into three (3) separate zones: anaerobic, anoxic and aerobic</li> <li>Add recycle pumps within the bioreactors to allow for internal mixed recycling</li> <li>Construct two (2) secondary clarifiers, complete with waste activated sludge (WAS) and return activated sludge (RAS) pumping</li> <li>BNR technology will require significantly more infrastructure construction (e.g., creation of anaerobic/anoxic selector zones) and larger bioreactor volume, compared to CAS (Option 3).</li> </ul>	$\begin{array}{c} & & \\$
Less Preferred	



PIC No. 4 February 9, 2022

### **Option 3 Conventional Activated Sludge (CAS)**

neet Phase 1 WWTP capacity of 30 MLD (and e effluent quality requirements), the following ponents are required:

Construct two (2) plug flow aeration tanks Aeration tanks will be up to 6m deep depending on geotechnical conditions Construct two (2) secondary clarifiers, complete with WAS and RAS pumping

### **Senefits**:

- Proven technology
- Lowest overall life-cycle cost
- Easy operation and maintenance
- Familiar to Region staff
- Ability to incorporate new technologies in the future

### Preferred





## WWTP Design & Mitigation Considerations

### **Key Design Considerations:**

- 1. Odour Control
- 2. Aesthetics
- 3. Energy Recovery Potential
- 4. Future flexibility
- 5. Traffic Impact

Rendering of the new WWTP from Reixinger Road (north-east facing).





South Niagara Falls Wastewater Solutions Municipal Schedule 'C' Class Environmental Assessment

Chlorination/ Dechlorination Contact Tanks

Disinfection Building

Maintenance Building Parking

**Electrical Substation** and Standby Gererator Boiler Stack

Waste Gas Burner

Anaerobic Digester Control Building Truck Loading Anaerobic Digesters

> Parking Admin Building

**Reixinger Road** 

Atomatic Gate/ **Automated Access** Recessed from Road

### **Preferred WWTP Layout (6811 Reixinger Road)**







### **Key Design Considerations**

### **Odour Control:**

- Leverage the right equipment for odour management
- Ensure odours generated are collected and treated



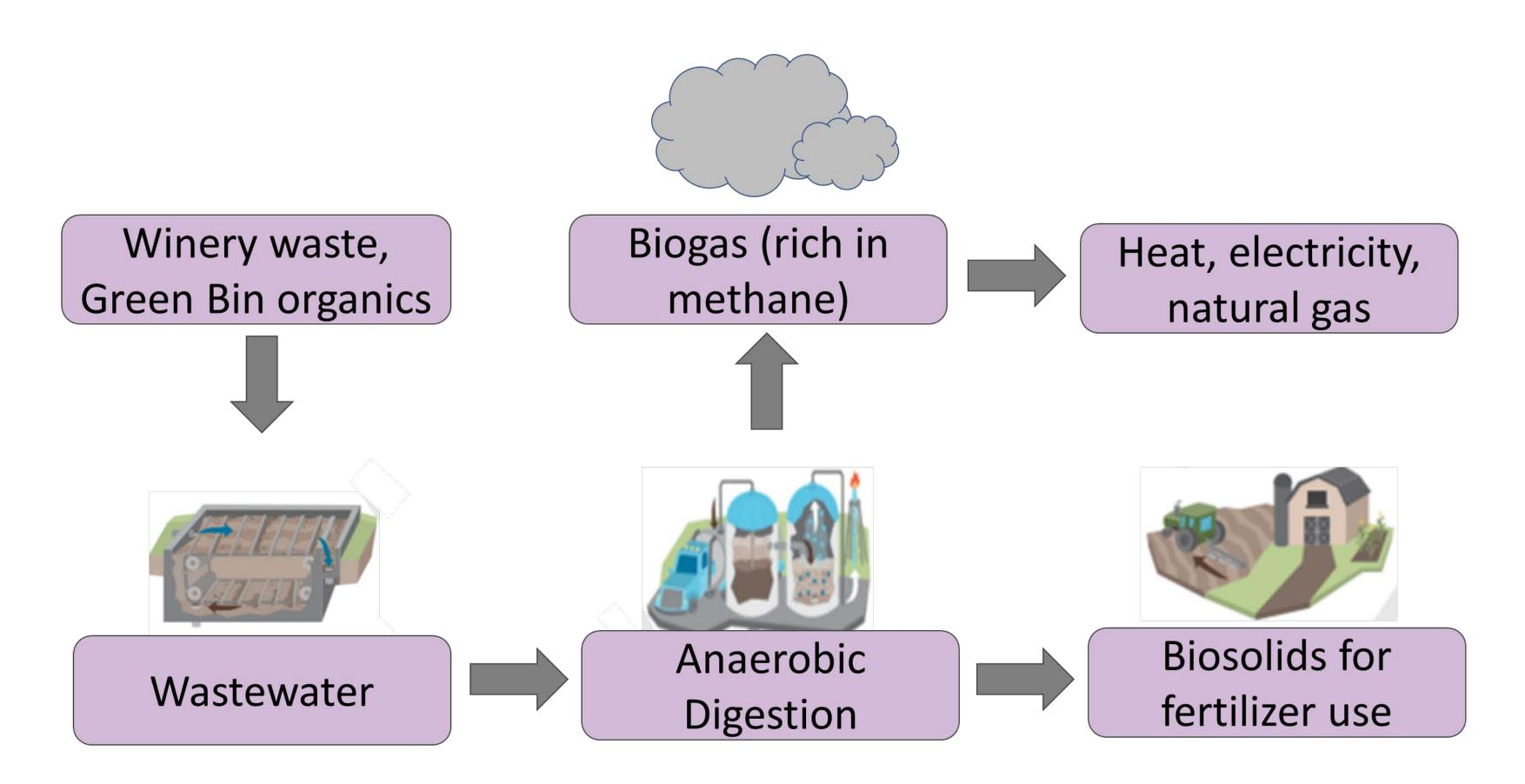


**South Niagara Falls Wastewater Solutions** Municipal Schedule 'C' Class Environmental Assessment



### **Energy Recovery Potential:**

- opportunities
- additional energy








PIC No. 4 February 9, 2022

### Anaerobic digesters sized for future energy recovery

Potential to accept winery waste or green bin organics in the future and leverage these materials to generate




## **Key Design Considerations**

### Most Developed Technology Available:

### **Conventional Activated Sludge Technology**

- Proven, reliable high level of treatment to meet and exceed effluent quality requirements
- Provides greatest flexibility to implement future enhancements for energy reduction and intensification



Example Conventional activated sludge aeration tanks

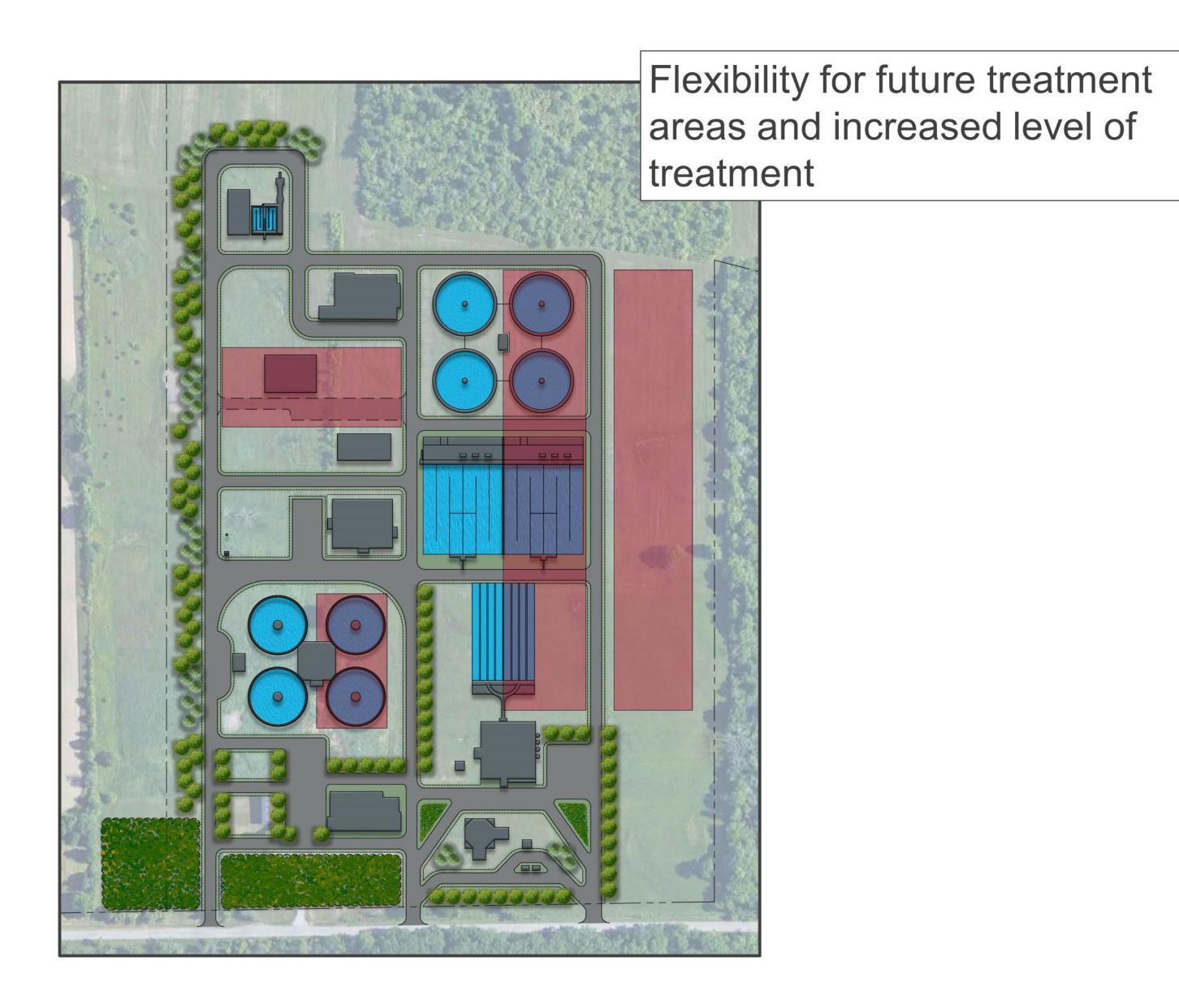






### Hydraulics Optimized for the Future:

- Eliminates the need for future pumping to accommodate enhanced treatment technologies
- Improves resiliency and minimizes energy costs associated with additional pumping





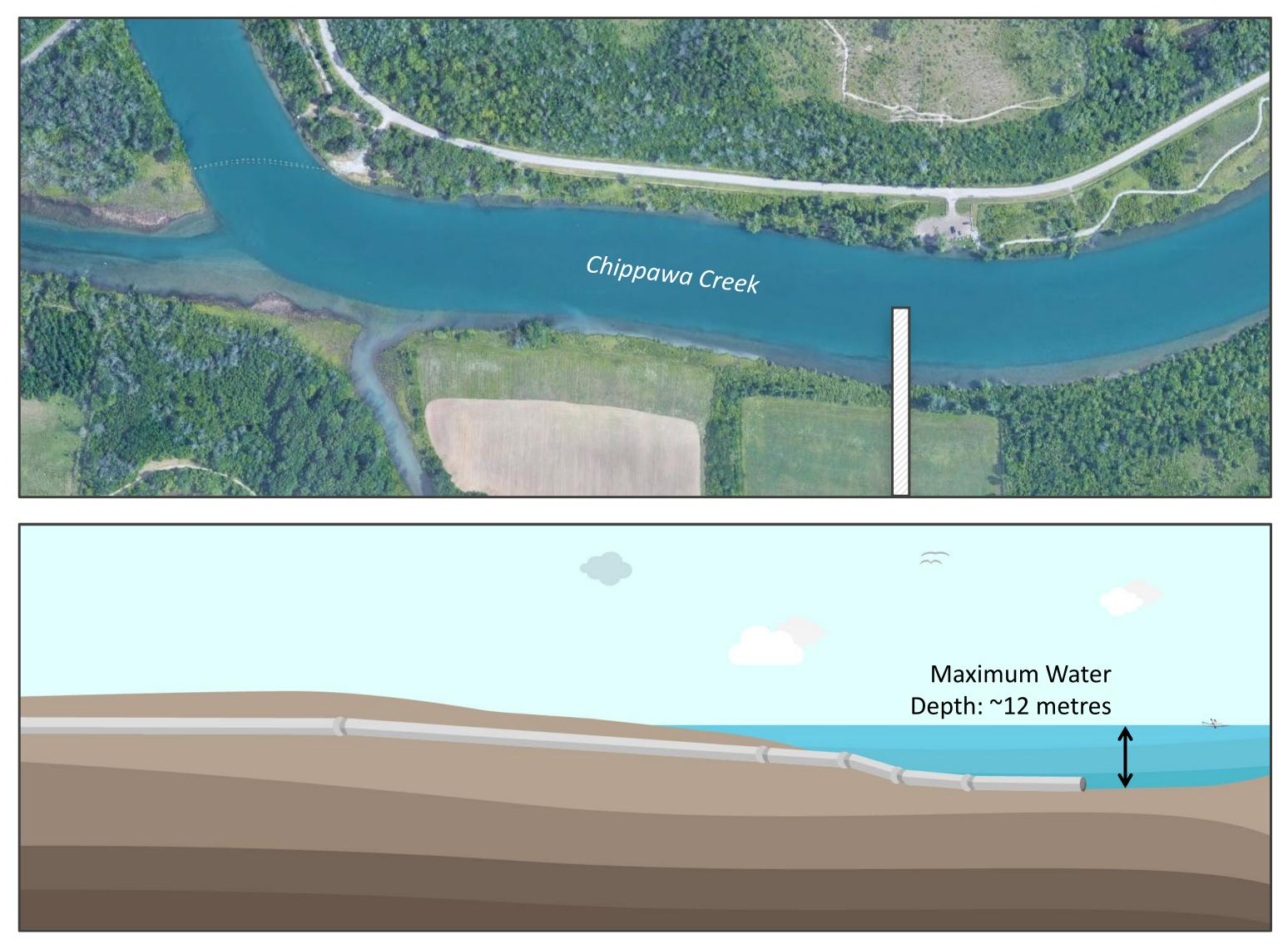




## **Outfall Design & Mitigation Considerations**

### **Preferred Outfall Location:**

- Proposed construction methodology
  - Mainly on-land construction
  - Outfall will sink to Chippawa Creek bottom
  - Minor in-water construction process (~2 days)
- Plant discharge meets MECP regulatory water quality standards and approvals
- > No anticipated long-term impacts to recreational water users or aquatic life (no surface level infrastructure)
- > No potential impact to marine archaeology discovered during investigations
- Associated on-land construction area may require further archaeological investigations
- > Alignment will minimize impact to natural environment features





February 9, 2022

### **Conceptual Outfall Profile**



## **Assimilative Capacity Study Recap**

## What is an Assimilative Capacity Study (ACS)?

Defines a waterbody's ability to receive treated wastewater without negatively impacting aquatic or human life

### What were the results?

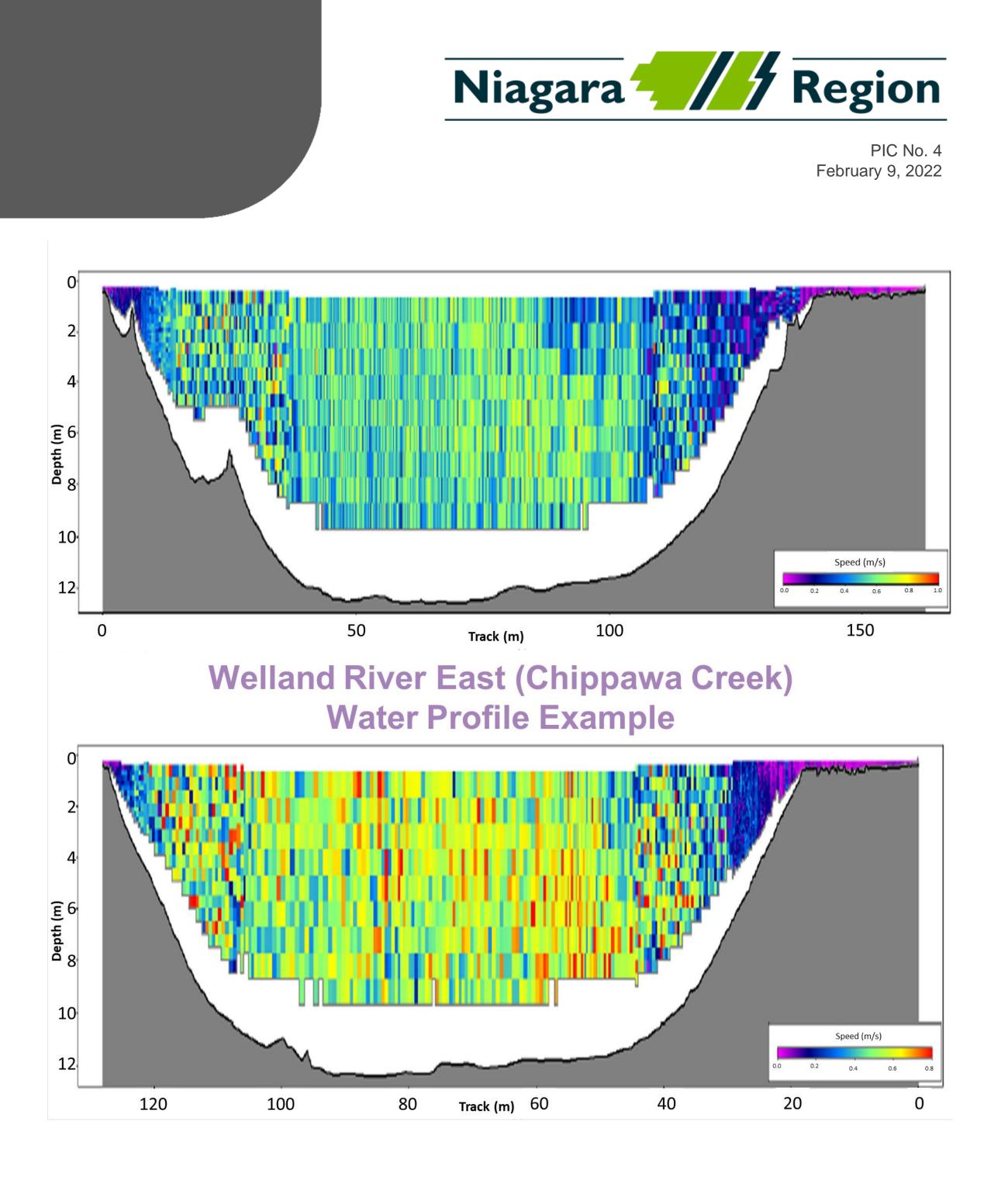
Recommended treated water criteria were agreed to with MECP. Niagara Region will monitor water quality to ensure no negative effects to aquatic or human life


Parameters	Effluent Objectives (mg/L) <sup>(1)</sup>	Effluent Limits (mg/L) <sup>(1)</sup>
Carbonaceous Biochemical Oxygen Demand (CBOD <sub>5</sub> )	15	25
Total Suspended Solids (TSS)	15	25
Total Phosphorus (TP)	0.5	0.75
Total Ammonia Nitrogen (TAN)		
May to October	6.5	8.8
November to April	12.0	15.0
E. Coli (CFU/ 100 mL) <sup>(2)</sup>	200	200


Notes:

- 1. Based on monthly average concentrations.
- 2. Based on monthly geometric means.










South Niagara Falls Wastewater Solutions Municipal Schedule 'C' Class Environmental Assessment

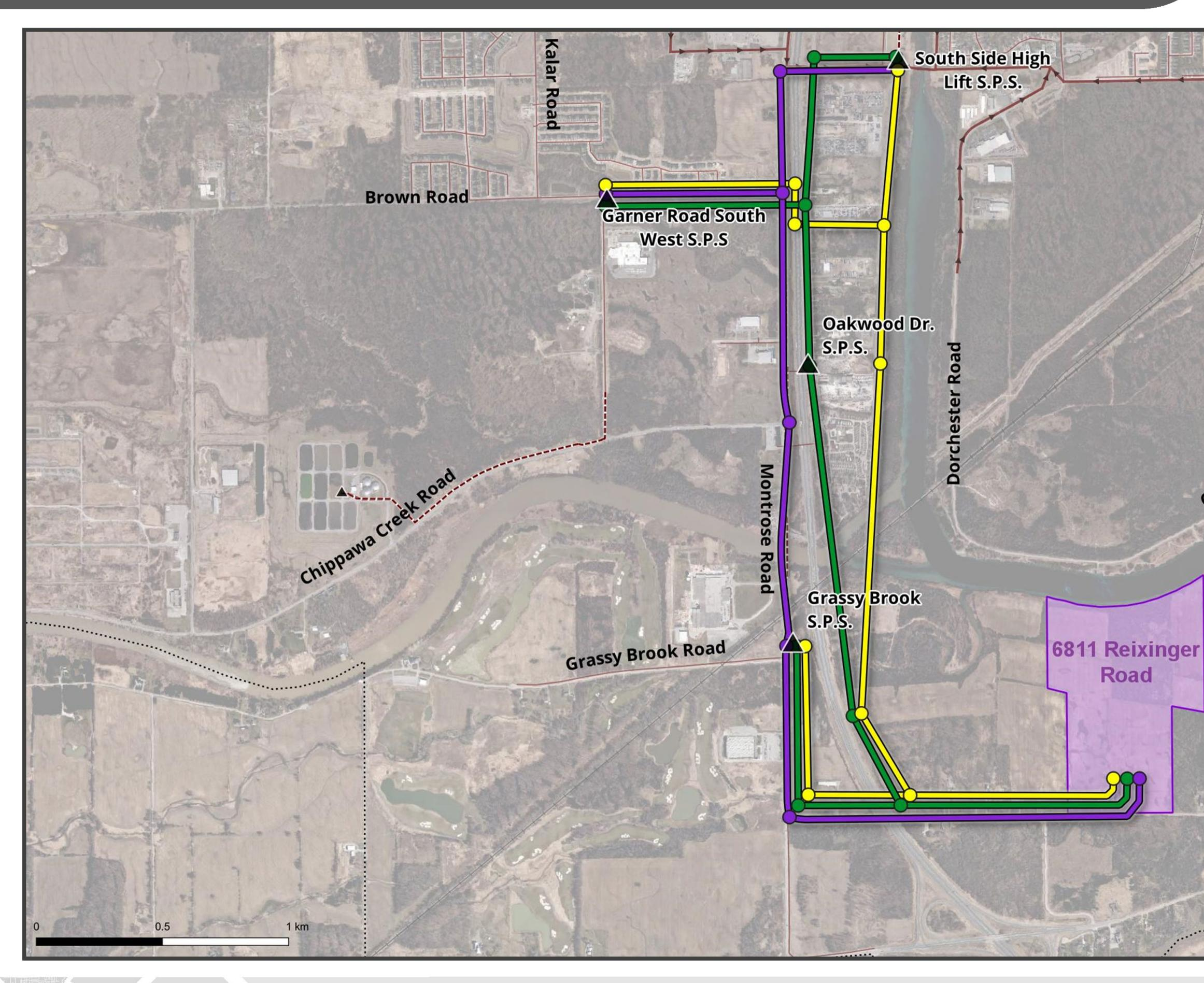
## Wastewater Collection System – Trunk Sewer







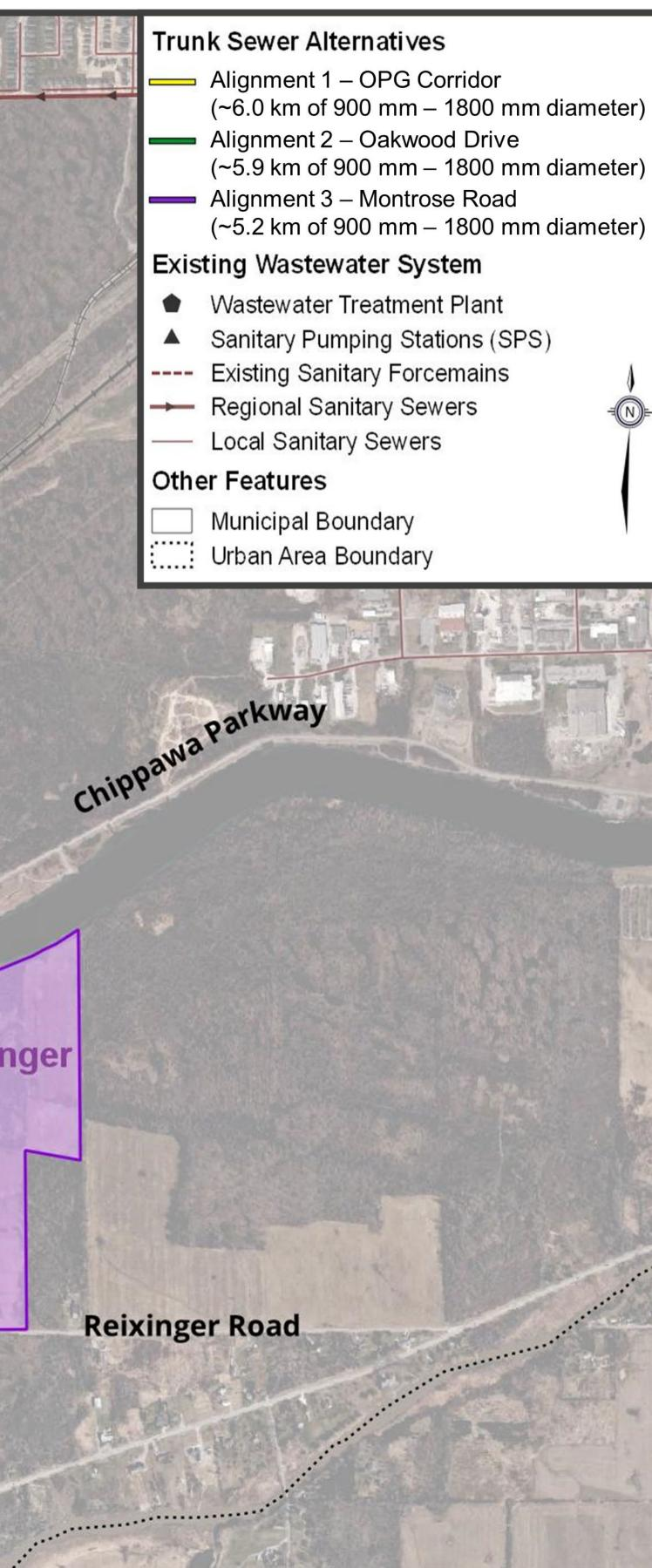
### **Trunk Sewer Alternatives**





South Niagara Falls Wastewater Solutions Municipal Schedule 'C' Class Environmental Assessment







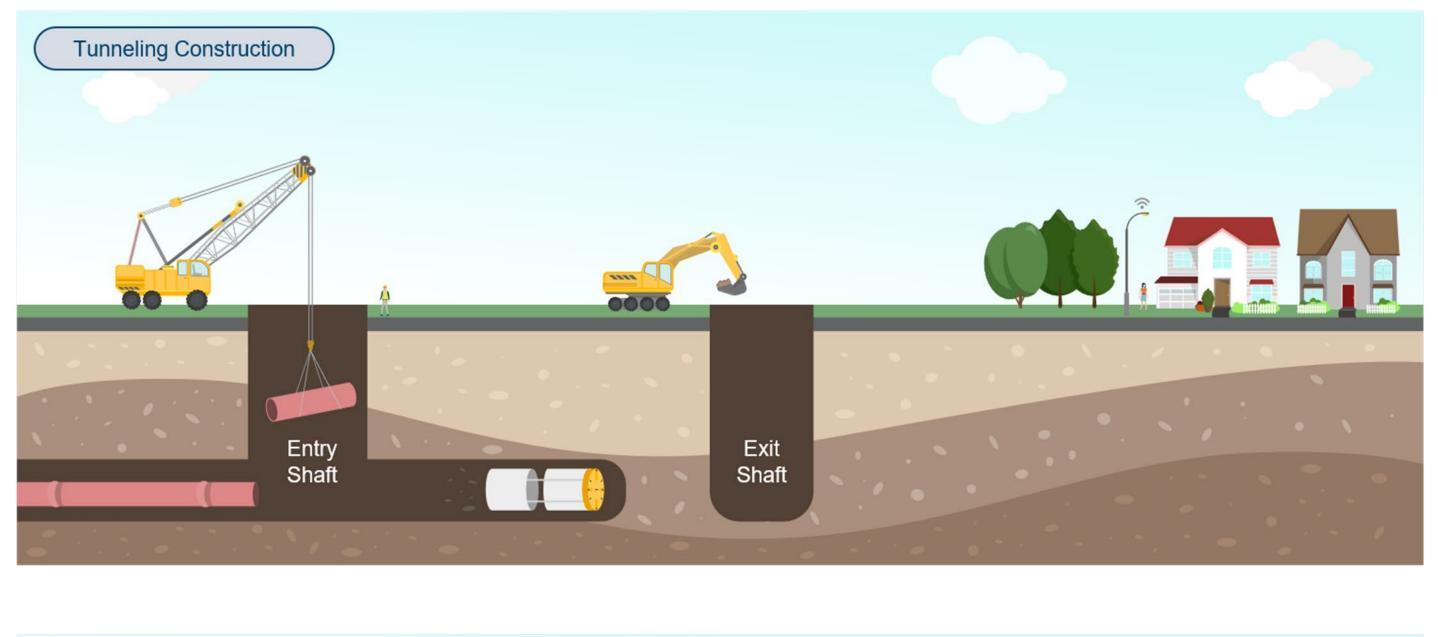
## **Trunk Sewer Considerations**

design concepts:

Trunk Sewer Investigations	Purpose	Report(s)
Natural Environment	<ul> <li>Avoid/minimize impacts to sensitive features (i.e., wetlands, protect woodlots, etc.) at shaft locations and during construction</li> <li>Mitigate impact at Welland River crossing</li> </ul>	Impact Assessment
Environmental Site Assessment (ESA)	<ul> <li>Avoid known sources of</li> <li>contamination (soil or groundwater)</li> </ul>	Phase 1 ESA Phase 2 ESA
Archaeological Assessment (AA)	<ul> <li>Avoid/mitigate on-land impacts at shaft locations or along alignment</li> </ul>	Stage 1 AA (on-land)
Cultural Heritage	<ul> <li>Confirm any significance at shaft locations or along trunk sewer</li> <li>alignment to remove/mitigate</li> <li>impact</li> </ul>	Impact Assessment Assessment Report
Geotechnical & Hydrogeological	<ul> <li>Confirm solution meets technical needs through subsurface(soil, bedrock, and groundwater) investigations</li> </ul>	Preliminary Assessment




### The following trunk sewer investigations and/or reports were completed to support the evaluation of alternative



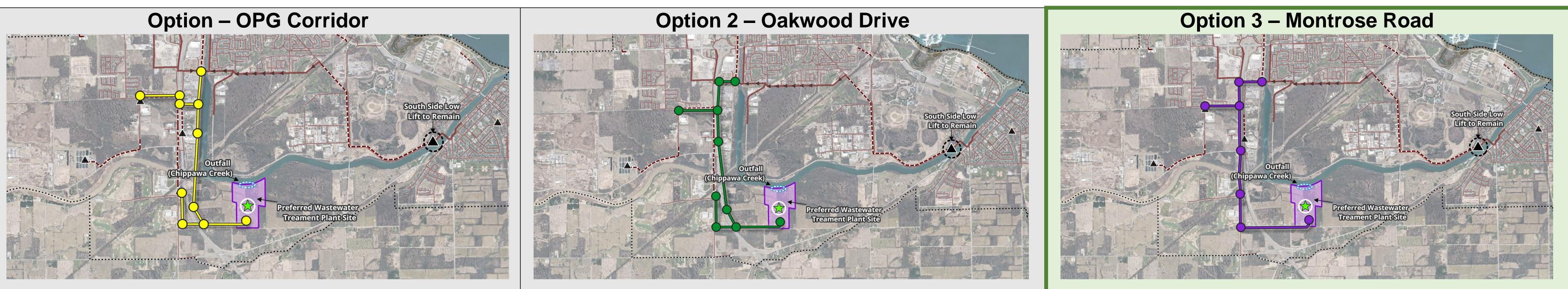


Proposed construction methods will consider minimized socio-economic impacts with tunnelled solutions.



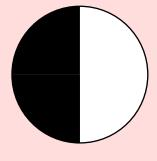


### **Trunk Sewer Evaluation**

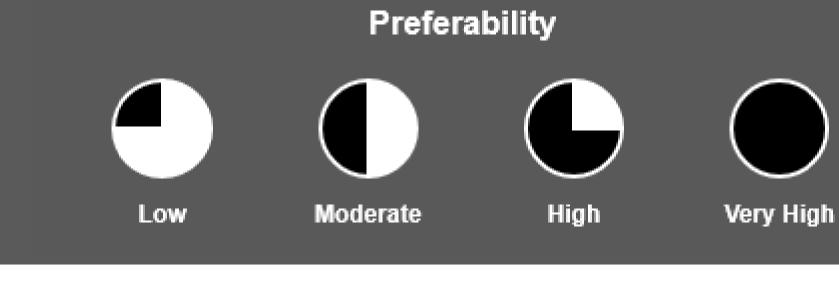


- Increased environmental impact with proximity to Hydro Canal (north alignment) and construction through Grassy Brook Park (south alignment)
- Requires significant water crossing of the Welland River and rail line to reach WWTP site
- Construction minimized within road right-of-way (ROW) reducing traffic impacts and local disruption
- Sewer length: ~6.0km of 900mm dia. to 1800mm dia. tunnelled sewer (longest alternative)
- Shaft locations: 11 12 Total (including inlet Pumping) Station)
- Preliminary cost estimates (consistent for all alternatives): Each shaft ranges from \$10,000 - 12,000/m and tunnelled sewers from \$7,000 - \$11,000/m
- No conflicts with Ministry of Transportation Ontario (MTO) setbacks
- Minimal conflicts with existing utilities
- Most expensive alternative

#### **Least Preferred**

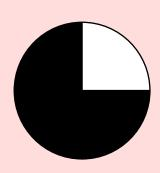






- Moderate environmental impact with south crossing of Grassy Brook Park to reach WWTP site. North alignments have minimal impact within road ROW
- Requires local road closure of Oakwood Drive for construction
- Sewer length: ~5.9km of 900mm dia. to 1800mm dia. tunnelled sewer
- Shaft locations: 9 10 Total (including inlet PS)
- Potential conflicts with overhead hydro and existing utilities along Oakwood Drive
- Significant section of Oakwood Drive encroaches with MTO's required setback
- Crossing near Oakwood Drive and new bridge structure outside of MTO's preferred 14m setback from property line
- Additional sewer along Montrose from Grassy Brook SPS is required to service future growth and hospital needs
- Second-most expensive alternative

#### **Less Preferred**





PIC No. 4 February 9, 2022

• Majority of alignment will be constructed within existing Road ROW limiting the need to purchase additional properties • Traffic control will be required along Montrose Road (more businesses and traffic compared to Oakwood Drive) No conflict with MTO

• Sewer length: ~5.2 km of 900mm dia. to 1800mm dia. tunnelled sewer (shortest alternative)

• Shaft locations: 8 - 9 Total (including inlet PS)

Welland River crossing drives depth at Reixinger with

opportunity to provide gravity sewer solution

 ROW has conflicting underground and overhead utilities that requires more coordination with stakeholders

Provides deep connections at Chippawa Creek Road and

Blackburn Parkway to accommodate future growth

• Least expensive alternative

#### Preferred



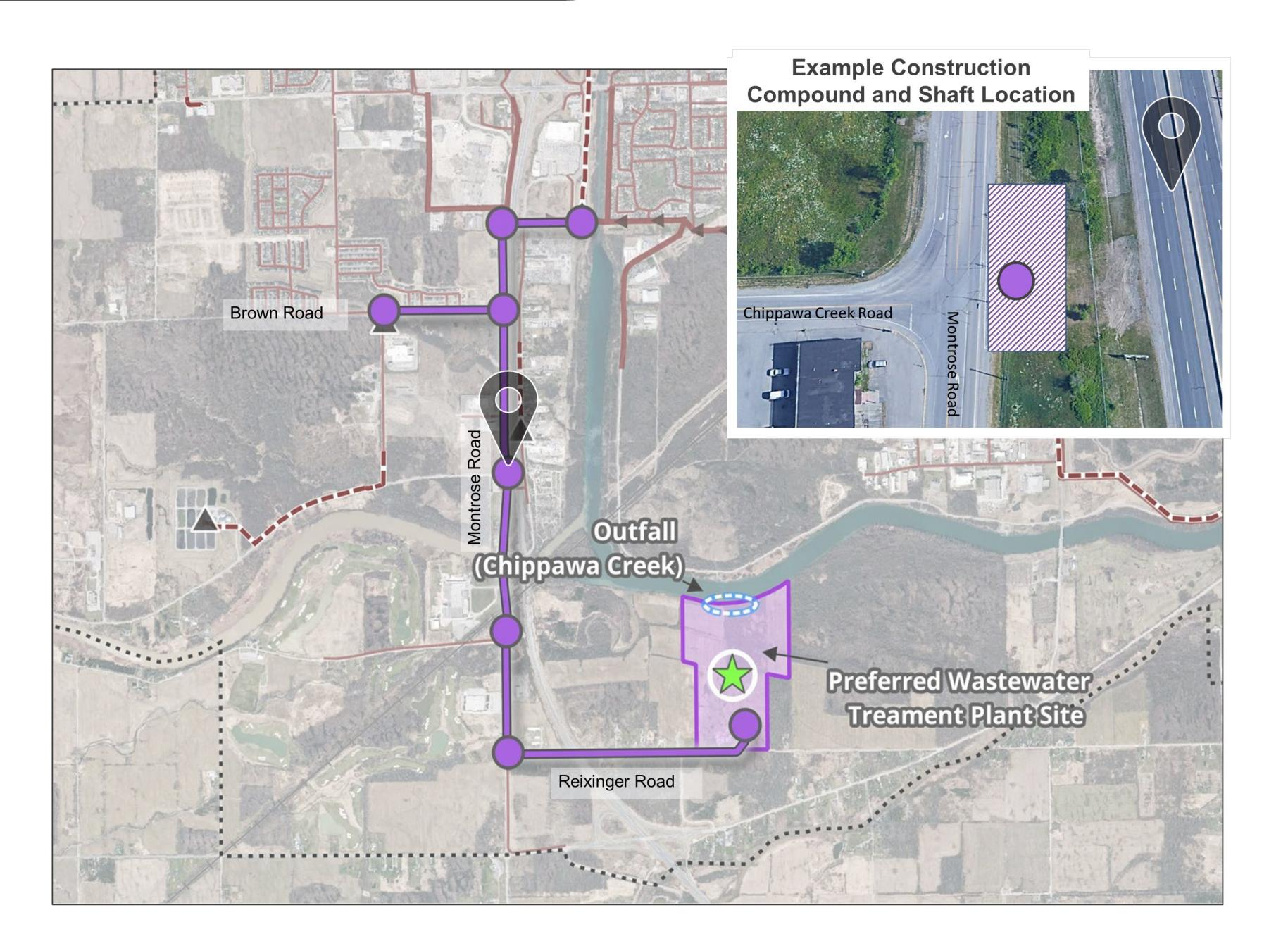


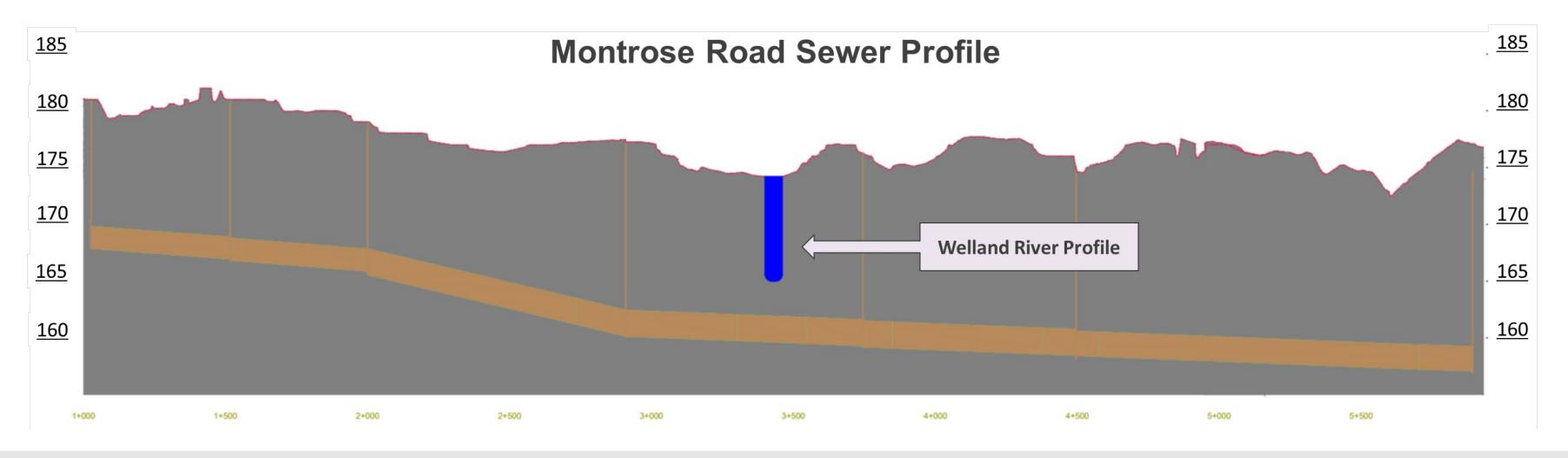
## Preferred Trunk Sewer - Montrose Road Design Concept

### • Sewer alignments within road right of way

- Temporary road closures:
  - Brown Road and Montrose Road
  - **Reixinger Road and Montrose Road**
- 7 Shaft locations required (+1 inlet at WWTP site)
  - Sewer diameters: 900-1800mm
  - Sewer lengths: 470-1370m
  - Shaft depths: 10-18m
- **Construction Methodology** 
  - Tunnelled sewer (incl. under Welland River)
  - Minimize surface level impacts
    - Construction activities focused to shaft locations only













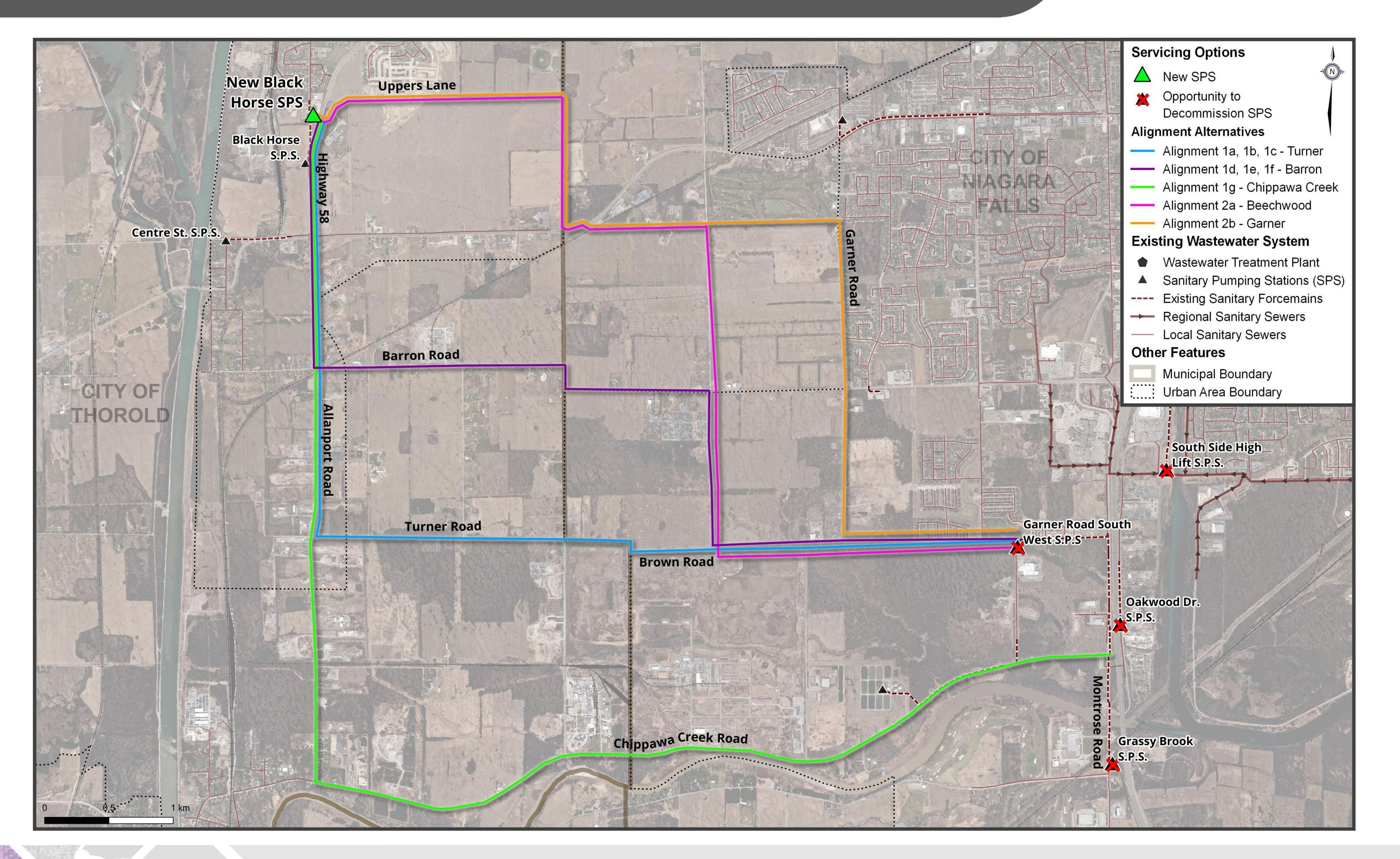
South Niagara Falls Wastewater Solutions Municipal Schedule 'C' Class Environmental Assessment

## Wastewater Collection System – Thorold Servicing Strategy





### **Thorold South Servicing – Alternatives**





South Niagara Falls Wastewater Solutions Municipal Schedule 'C' Class Environmental Assessment





## **Thorold South Servicing Considerations**

alternative design concepts:

## **Thorold South Servicing Investigations Natural Environment Environmental Site Assessment (ESA) Archaeological Assessment (AA) Cultural Heritage Geotechnical & Hydrogeological**

**Flow & Growth Projections** 





### The following Thorold South investigations and/or reports were completed to support the evaluation of

### Purpose

Avoid/mitigate impacts to sensitive features (i.e., significant wetlands, protect woodlands, etc.) at new SPS site, shaft locations and sewer alignments (outside of road right of way)	•	Impa
Ability to avoid sources of contamination (soil or groundwater) if identified at new SPS site or outside road ROW	•	Phas
Avoid/mitigate on-land impacts if identified at new SPS site or outside road ROW	•	Stag Stag
Confirm any significance along sewer alignment to remove/mitigate impact	•	Impa Asse
Ensure sewer solution meets technical constructability needs (tunnelled or open-cut alternatives) through subsurface (soil, bedrock and groundwater) investigations	•	Preli
Confirm strategy with Cities of Niagara Falls and Thorold to support future anticipated servicing needs Resilience to changing environment	•	Tech Base



PIC No. 4 February 9, 2022

### Report(s)

act Assessment

ase 1 ESA

ge 1 AA ge 2 AA (new SPS site only)

act Assessment sessment Report

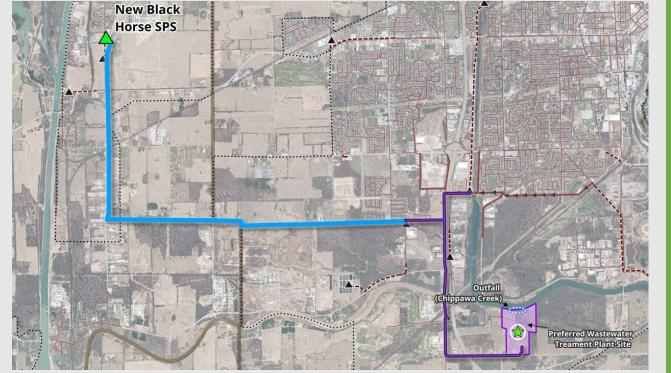
liminary Assessment

hnical Memorandums seline Assessment



## **Thorold Servicing – Evaluation**

### **Option 1A/B/C Turner Road**



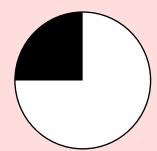
#### **Pros:**

- Supports servicing existing and future land use south of Lundy's Lane
- Brown Road alignment supports future servicing areas in Niagara Falls

#### **Cons:**

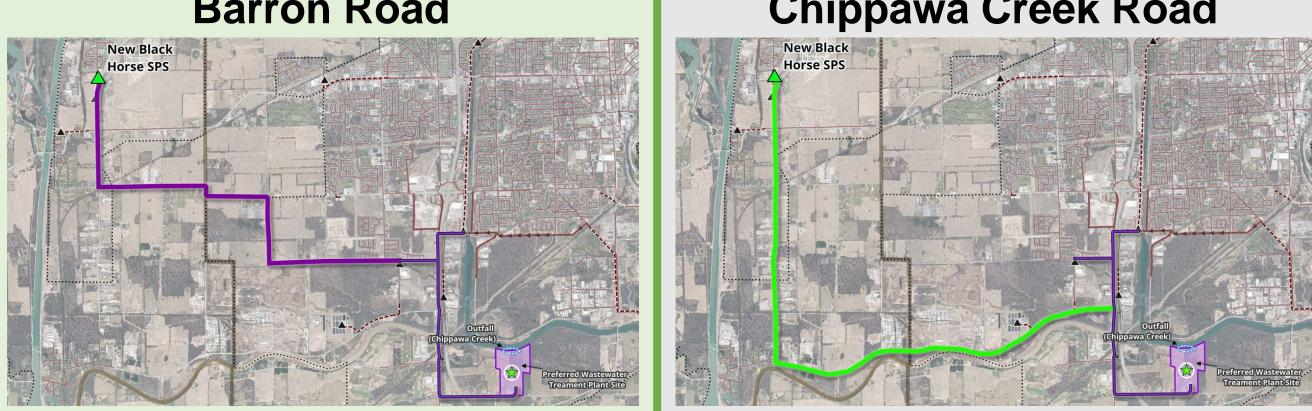
- Most significant impact to environmental features (Provincially Significant Wetland and additional creek crossings)
- Alternative requires additional environmental approvals. If approved, would require significant mitigation on Turner Road
- Additional easement and forcemain costs
- Requires Highway 58 servicing easement
- Requires longer alignment and longer deep trunk on Turner Road

#### Least Preferred





**Option 1D/E/F Barron Road** 



#### **Pros:**

- No major environmental im
- Avoids wetland approval red
- Facilitates servicing of existing future land use south of Lur
- Brown Road alignment supports future servicing areas in Niagara Fa
- Deep sewer along Barron Road supports future servicing

#### Cons:

- Shallow Barron Road sewer reduces gravity servicing of Allanport South area
- Additional easement costs
- Requires Highway 58 servicing easement
- Forcemain requires air release and drain
- Requires longer alignment and longer deep trunk on Turner Road

#### Preferred

**South Niagara Falls Wastewater Solutions Municipal Schedule 'C' Class Environmental Assessment** 

#### Preferability



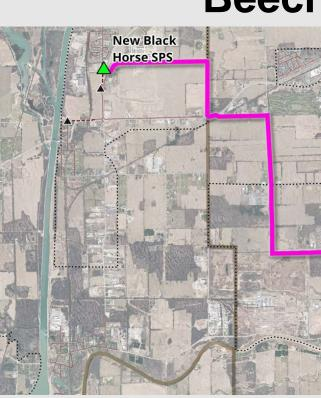






### **Option 1G** Chippawa Creek Road

### **Option 2A** Beechwood



ipact
quirements
ing and
ndy's Lane

E		S	
	2	d	

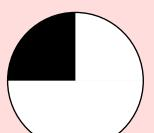
### **Pros:**

• Supports servicing existing and future land use south of Lundy's Lane and near Port Robinson

#### Cons:

- Potential environmental impact with proximity to Welland River
- Chippawa Creek Road provides minimal servicing benefits to Niagara Falls areas
- Requires Highway 58 servicing easement
- Forcemain will require air release and drain
- Additional easement costs
- Requires longer alignment and longer trunk on Chippawa Creek Road (increased risk of dewatering)
- Higher costs

### **Least Preferred**



#### **Pros:**

- No major environmental impact
- Beechwood alignment facilitates future servicing for areas of Niagara Falls
- Brown Road alignment and depth supports future servicing for south limits of Thorold South
- Alignment is mostly greenfield and rural road construction
- Direct and shorter alignment route

#### Cons:

- Does not benefit servicing Allanport Road area in Thorold South
- Requires coordination of Uppers Lane alignment and Lundy Lane crossing

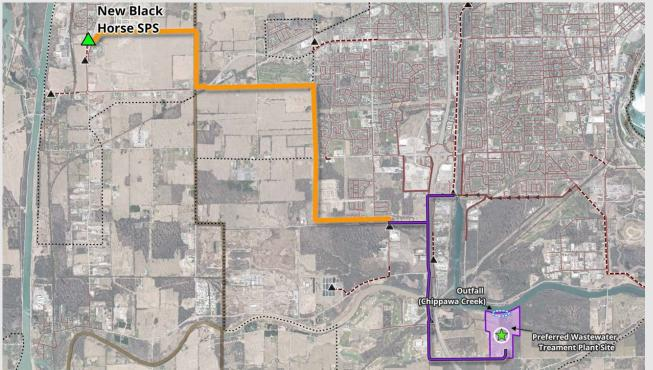
#### Less Preferred





PIC No. 4 February 9, 2022

### **Option 2B** Garner



### **Pros:**

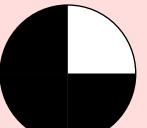
- No major environmental impact
- Garner Road alignment supports future Niagara Falls servicing
- Alignment is mostly greenfield and rural road construction
- Direct and shorter alignment route

### Cons:

- Does not benefit servicing Allanport Road area in Thorold South
- Requires construction along recently serviced and paved Garner Road
- Infrastructure and urban conflicts present on Garner Road
- Brown Road alignment is less supportive for future servicing
- Requires advanced coordination for Uppers Lane alignment and Lundy Lane crossing





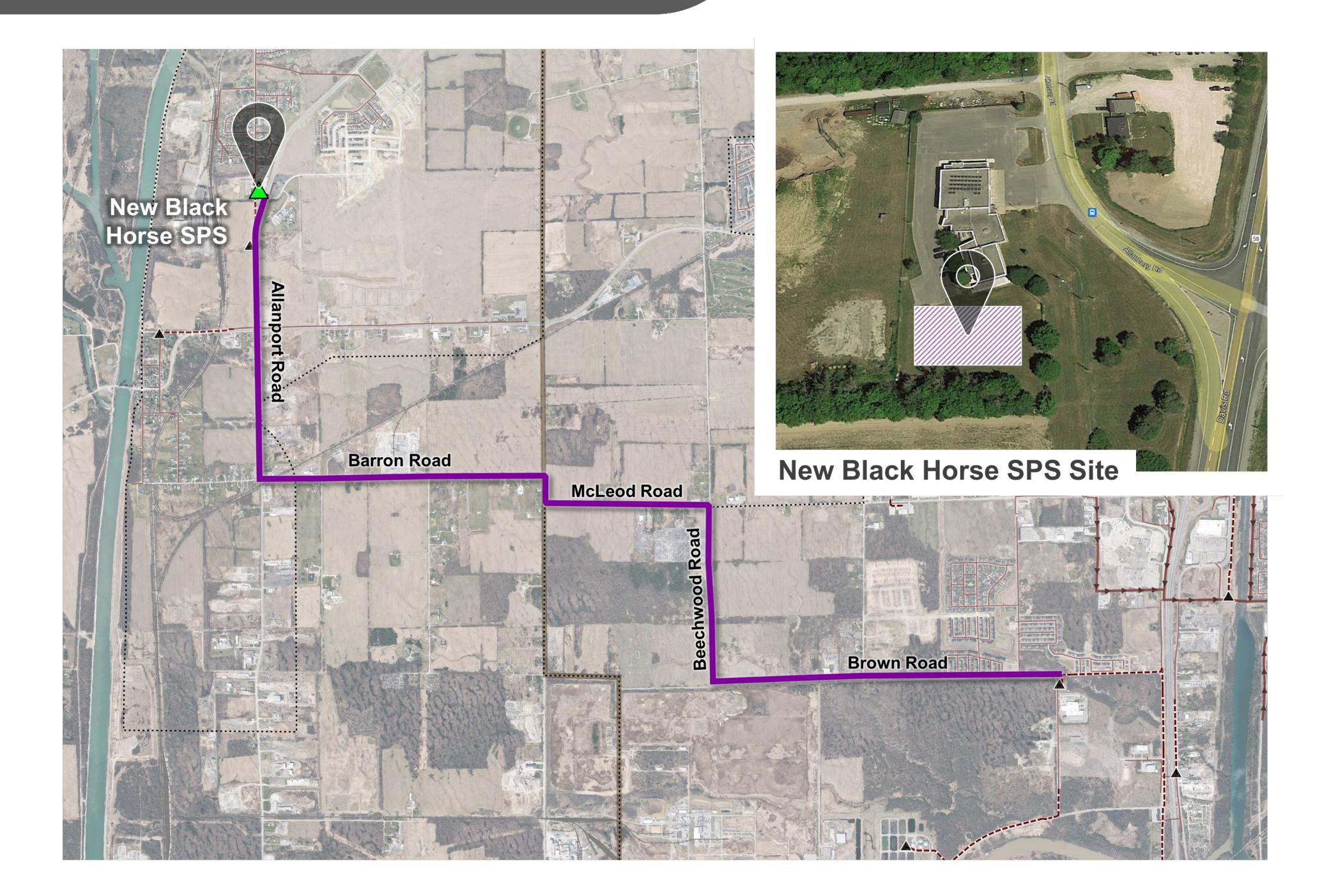


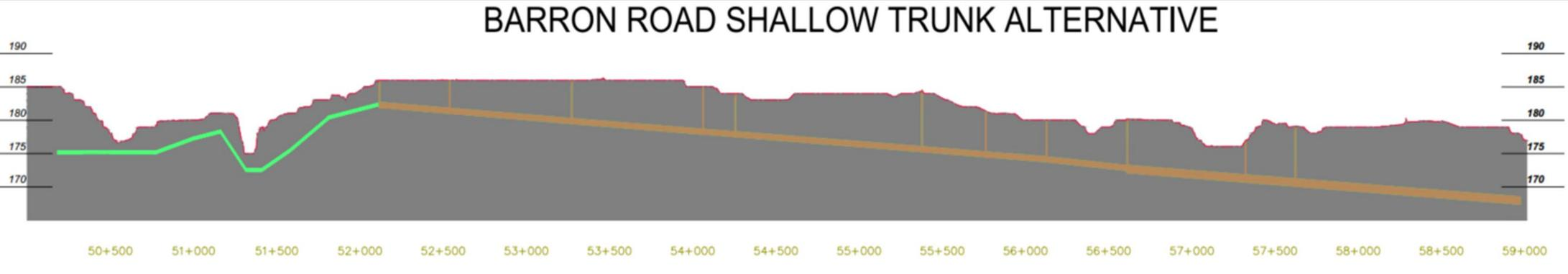


## **Preferred Thorold South Servicing**

- Servicing alignment supports future growth areas in Cities of Niagara Falls and Thorold
- New Black Horse SPS site selected at 701 Allanburg Road, Thorold (south of existing fire station)
- Alignment anticipated within Road right-ofway (with exception of Allanport Road north of Hwy 20 which has MTO ownership)
- Infrastructure will mainly be constructed by open-cut. Trenchless construction will be considered for crossings (watercourse and utilities) and due to depths along Brown Road near Montrose Road
- Traffic impacts can be minimized through construction practices











### **Program Cost Estimate**

### Project Components

South Niagara Falls Wastewater Treatment Plant

New South-West Trunk Sewer – South Niagara Falls

New South-West Trunk Sewer

Black Horse Sanitary Pumping Station (SPS)

New South Niagara Falls Outfall

Black Horse Forcemain

Peel Street SPS Upgrades and Forcemain

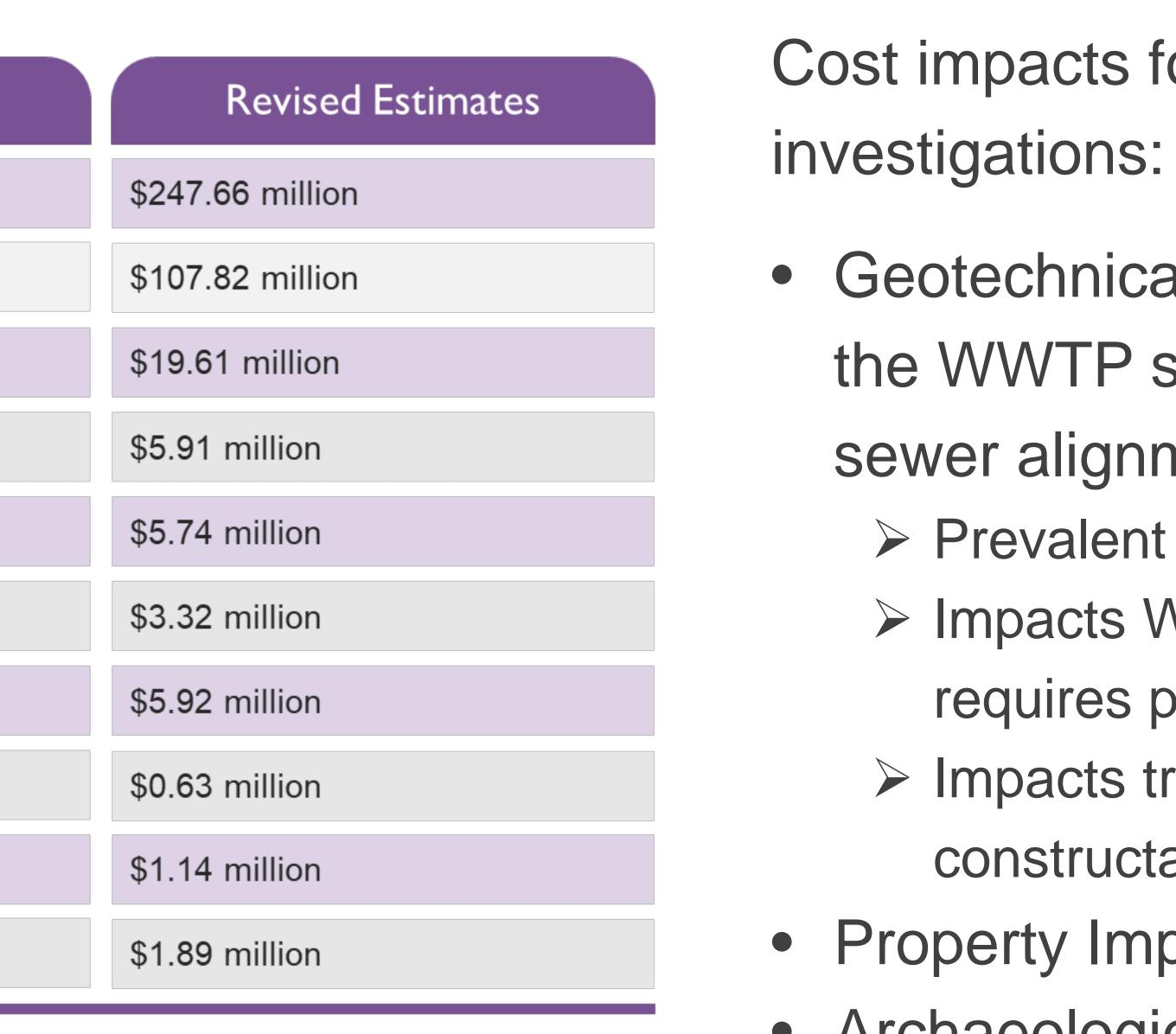
South Side High Lift SPS Decommissioning

Garner, Oakwood, Grassy Brook SPS Decommissioning

McLeod Road Overflow Diversion









Approved by Council in September 2021



- Cost impacts following Phase 3
- Geotechnical conditions (soils) at the WWTP site and along trunk sewer alignment Prevalent across the study area Impacts WWTP foundation – requires piles Impacts trunk sewer tunnelling constructability • Property Impacts
- Archaeological Impacts




## Impacts, Mitigation and Approvals

- Minimize impacts to environmental and archaeological features
- Maximize buffer from existing and future neighbouring properties
- Meet MECP setback requirements
- Optimize Wastewater Treatment Plant with flexibility for future treatment technology, expansions, and changing environment
- Key investigations required for detailed design:
  - > Stage 2 Archaeological Assessment (AA) for sewer shaft locations and portions of the Wastewater Treatment Plant site
  - $\succ$  Stage 3 AA for plant outfall construction areas (as required)
  - $\succ$  Natural Environment Monitoring (to reduce potential construction impacts)
  - Advanced Geotechnical and Hydrogeological investigations
  - Traffic Impact Assessment / coordination with Cities of Niagara Falls and Thorold

MUVING Water Forward

South Niagara Falls Wastewater Solutions provides recommendations that will:





## **SNF Wastewater Solutions Program Overview**

- Program Components:
  - New Wastewater Treatment Plant and outfall,
  - New Montrose Trunk Sewer, and,
  - New Thorold South Servicing.
- requirements.
- Ability to phase in capacity at the WWTP in the future.
- - Captures peak flows and provides conveyance storage,
- changing regulations and needs.

MUVINU Water Forward

Addresses 2041 growth needs plus 2051 growth needs with flexibility for long term capacity

• Provides significant environmental benefits through optimizing wet weather management:

Minimizes overflows and flooding events across the study area, and,


Future connectivity and flexibility supports additional servicing and benefits.

• Current infrastructure planning and technology principles help the Region respond to





## **Project Timeline and Phase 3 Tasks**



- Study commencement
- Agency & stakeholder pre-consultation workshops
- Review of baseline data & information
- Define problem & opportunity statement
- **Public Information**  $\bullet$ Centre No. 1

- Prepare natural, hydrogeologic social, cultural, archaeological economic inventory
- Identify potential impacts and h address them
- Supporting technical analysis a studies
- Identify key factors and conside
- Determine detailed criteria for strategy
- Identify alternative solutions
- **Public Information Centre No. 2**



Phase 1

ical, I &	<ul> <li>Evaluate alternative solutions</li> </ul>	Validate
	<ul> <li>Select preliminary preferred plant site</li> </ul>	<ul> <li>Identify alternat</li> </ul>
how to	<ul> <li>Select preliminary preferred plant outfall location</li> </ul>	Prepare
and	<ul> <li>Select preliminary preferred sewer alignments</li> </ul>	<ul> <li>Identify address</li> </ul>
derations	Public Information Centre No. 3	<ul> <li>Select provide the select provides the select pro</li></ul>
overall		technol
		Public     No. 4

Phase 2



PIC No. 4 February 9, 2022

- te preferred solution
- y design concept atives
- re detailed inventory
- y impacts and how to ss them
- preliminary preferred ptual design and ologies
- **Information Centre**

- Confirm preferred design concepts and technologies
- Finalize Environmental Study Report
- Notice of study completion
- Finalize conceptual design
- File study report
- Public review period

Phase 3

#### Phase 4

## We want to hear from you!

- Visit our website: www.niagararegion.ca/projects/south-niagara-fallstreatment-plant
- Provide PIC No. 4 feedback on the website from February 9 to 23, 2022
- Sign-up to receive study notifications on the website, including notice of study completion when the final report is available for public review

For any Class EA questions, please contact the **Project Manager:** 

Lisa Vespi, P.Eng., PMP

new.treatment.plant@niagararegion.ca





Q

### **Next Steps:**

Today: PIC No. 4 (present conceptual design elements for the new WWTP, outfall location, and collection system strategy)

## study reporting for public review

May 2022: Issue Notice of Completion and initiate 30-day public review for the Environmental Study Report

**2022:** Post EA - Design & Construction (WWTP & Sewer)

**2027:** Post EA - Estimated plant in-service date



PIC No. 4 February 9, 2022

March/April 2022: Validate design concepts and finalize all

